ARCHIVES OF ENVIRONMENTAL PROTECTION

vol. 40 no. 1 pp. 87-99 2014

VERSITA

PL ISSN 2083-4772 DOI: 10.2478/aep-2014-0007

© Copyright by Polish Academy of Sciences and Institute of Environmental Engineering of the Polish Academy of Sciences, Zabrze, Poland 2014

IMPACT OF THE SALINITY GRADIENT ON THE MOLLUSC FAUNA IN FLOODED MINE SUBSIDENCES (KARVINA, CZECH REPUBLIC)

KAMILA KAŠOVSKÁ¹, ŁUKASZ PIERZCHAŁA²*, EDYTA SIERKA³, BARBARA STALMACHOVÁ¹

¹Institute of Environmental Engineering, Faculty of Mining and Geology,

VŠB-Technical University of Ostrava,

Czech Republic, 17.listopadu 15, 708 00, Ostrava

²Central Mining Institute, Department of Water Protection,

Poland, Plac Gwarków 1, 40-166, Katowice

³Department of Geobotany and Nature Protection, Faculty of Biology and Environmental Protection, Silesian University

Poland, Jagiellońska 28, 40-032 Katowice

*Corresponding authors e-mail: |pierzchala@gig.eu

Keywords: Molluscs, water salinity, mine subsidence, Karvina, Czech Republic.

Abstract: This paper presents the impact of salinisation on the aquatic mollusc fauna in flooded mine subsidences in the Karvina region (Czech Republic). The results of the previous research on salinity in flooded mine subsidences show that some of them contain a high content of dissolved inorganic substances (above 1000 mg·1·1). These substances can affect the vegetation and animals occurring in the water and the surrounding area. The phylum of *Mollusca* was selected as a model group for the fieldwork as it includes species with the proven bioindication potential.

The occurrence of aquatic mollusc species was studied at 10 sites. The sites were selected based on the content of dissolved substances (the salinity gradient from <500 to >1000 mg·l⁻¹. A total of 12 aquatic mollusc species were found, including one species identified as a potential bioindicator of the negative effect of salinisation on aquatic biota.

The analysis showed statistically significant positive correlations between the content of dissolved inorganic substances and the presence of alien species *Potamopyrgus antipodarum* (J.E. Gray, 1843). The gradient of salinity significantly affects the species composition of the mollusc fauna in flooded mine subsidences and may affect the biodiversity of this group.

INTRODUCTION

The increasing salinity (as a concentration of dissolved inorganic ions, further referred to as TDS) in surface freshwater ecosystems is becoming a serious problem worldwide [38, 52, 21, 22], including the Czech Republic, especially in post-industrial structures, such as flooded mine subsidences [25, 43]. Salinity is also regarded as one of the most important environmental contamination types occurring in freshwater. Although dissolved salts are

natural components of freshwater and some aquatic systems have naturally high salinity levels the impact of excessive concentrations of dissolved salts derived from the human activity may have profound and measurable effects on freshwater aquatic ecosystems [15, 50, 19, 21, 31, 13, 14, 27]. Human activities, such as removal of vegetation [51, 40], irrigation, mining [45] and industrial discharges [36, 37, 38, 39] may lead to a salinity increase.

As evidenced by the previous research, the impact exerted by the increased salinity on freshwater organisms [7, 10, 23, 31] is currently a worldwide environmental issue, including in particular the protection of biodiversity of freshwater organisms. Although the study by Kefford et al. [22] also proved that the tolerance of freshwater organisms to salinity does not differ significantly, it is necessary to verify this statement and compare it on a global scale. The comparison should account for different measurement methods (and hence different units), as well as different approaches to this concept in different parts of the world.

Several studies have been recently conducted in the field of lethal effects of different salinity levels on molluscs and other macroinvertebrate species [21, 23, 52, 53], as well as field research performed in wetlands, riverine ecosystems and marine biotopes [13, 14, 15, 31]. Macroinvertebrates (also molluscs) are able to respond to changes in the water conditions and thus they may act as indicators of the biotope health. Their presence or absence can indicate the extent of pollution. From a logistic perspective, they are good research objects, because they are abundant, easily surveyed and taxonomically rich [11]. The diversity and abundance of molluscs can provide accurate information about the overall health of the freshwater biotope. The present research focused on several physico-chemical properties of water and the composition of the aquatic malacocoenosis [48].

The available data indicate that salinity above 1000 mg·l⁻¹ [34, 33] may have an adverse effect on aquatic biota. According to the aforementioned studies and the study by Stalmachová et al. [46], water in the flooded mine subsidences is characterised by an increased content of chlorides and sulphates (caused by leaching of tailings – mining waste rock) and consequently the water salinity is above 1000 mg·l⁻¹.

There have been no prior field research, neither on mollusc communities in flooded mine subsidences in the Czech Republic, nor on their response to salinity. The required data from Central Europe (Czech Republic, Poland) is missing and it is necessary to fill this gap.

This study evaluates whether the increasing salinity affected the aquatic mollusc fauna in the flooded mine subsidences and compares the results with field studies from Poland [48] and laboratory studies (ecotoxicity) from Australia and Africa. The second objectives of this study was to identify species that are potentially useful for bioindication of the increasing salinity in the flooded mine subsidences.

MATERIALS AND METHODS

Study area

The study area is located in Northeastern Moravia, the Czech Republic, the Karvina region (Fig. 1). The entire region is strongly affected by underground coal mining. The coal mining influences the vertical movement of the geological beds above the working area. The character and strength of this movement depend on the thickness of the coal



strata, the depth of their dipping and the hydrology [41]. This results in the ground sinking above the coal excavation [44]. After a certain period of time, subsidence hollows are filled with surface and ground water. Consequently, mining subsidence reservoirs are created and eventually colonised by macrophytes, invertebrates (insects, molluscs etc.), amphibians and waterfowl.

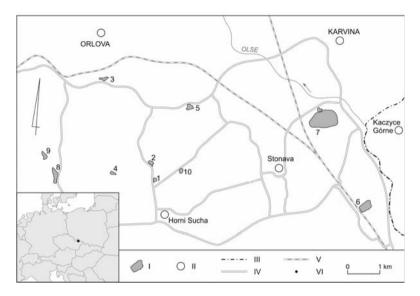


Fig. 1. Location of the study area: I – reservoirs: 1 – U cesty, 2 – Barbora,3 – U Obalovny, 4 – František skládka, 5 – U Kostela, 6 – Louky, 7 – Darkov, 8 – Bartošůvka, 9 – Pod lessem, 10 – Solecká; II – towns; III – border; IV – roads; V – railways; VI – location of study area

This type of reservoirs is characterised by a relatively shallow, regular shape, gentle slopes of the shores, a flat bottom and, in most cases, a depth of 6.5 m [20]. Waters in these reservoirs are stirred several times throughout the year (polymictic reservoirs). Intensive mixing of the water column causes the transfer of bottom sediments, which reduces the water transparency [9]. This flow results in oxygenated water and consequently in rapid aerobic decomposition of suspended organic matter, and hence an increase in available nutrients [35].

The vegetation is very similar to wetlands and consists of emergent species such as *Phragmites australis* (Cav.) Trin. Ex Steud), *Typha angustifolia* (L.) *T. latifolia* (L.), aquatic flora such as *Batrachium aquatile* (L.) Dumort., *Myriophyllum verticillatum* (L.) and woody species from the genera *Betula sp.*, *Populus sp.* or *Salix sp.* along the shores, and in reclaimed parts – mostly *Fagus sylvatica* (L.), *Carpinus betulus* (L.), *Alnus glutinosa* (L.) Gaertn. Flooded mine subsidences are also good refugia for amphibians, reptiles and bird species.

The research on water salinity in the flooded mine subsidences was conducted at 10 sites located in the Karvina region. The sites were selected based on the previous research performed by VŠB-Technical University of Ostrava. The detailed description of

www.journals.pan.pl www.journals.pan.pl

the sites is presented in Table 1. The sites were divided into two groups according to their size and depth: sink lakes (100 m² in area and 2 m deep) and slide pools [42].

Table 1. Description of the research objects

Number	Name	Dissolved components (mg·l ⁻¹)	Location	Effect of soil overburden, tailings presence	Characteristics
1	U cesty	> 1000	Horní Suchá 49°48'40" 18°28'49"	tailings remediation from the shore	Primary subsidence lake
2	Barbora	> 1000	Horní Suchá 49°48'57" 18°28'41"	N, E and partly S made of PT, in the E part - reclaimed soil	Primary subsidence lake
3	U Obalovny	> 1000	Karviná – Doly 49°50'26" 18°27'05"	NE tailings material	Primary subsidence lake
4	František skládka	500–1000	Horní Suchá 49°48'50" 18°27'32"	S part with tailings	Primary subsidence lake
5	U Kostela	500–1000	Karviná – Doly 49°50'04" 18°29'26"	reclamation since 1999	Primary subsidence lake
6	Louky	500-1000	Karviná – Louky 49°48'37" 18°34'17"	reclamation 1996– 2008	Secondary large subsidence lake
7	Darkov	500-1000	Karviná – Darkov 49°50'06" 18°33'03"	N and NE part with tailings, reclamation 1997–2014	Primary subsidence lake, reclaimed banks
8	Bartošůvka	< 500	Havířov – Suchá 49°48'43" 18°26'04"	NE part with tailings	Primary subsidence lake, reclaimed banks
9	Pod lesem	< 500	Havířov – Suchá 49°49'01" 18°25'44"	reclaimed 2003–2010	Primary subsidence lake
10	Solecká	< 500	Horní Suchá 49°49'21" 18°29'02"	NW part with tailings, penetrating to the bottom	Primary subsidence lake

Description of mollusc communities in flooded mine subsidences

Aquatic species were obtained using a metal sieve with a diameter of 20 cm (mesh size 0.8×0.8 mm) by washing out the aquatic vegetation and bottom substrate; in addition, some direct collection from objects submerged in water (fallen logs, litter) was performed. Harvesting was carried out for 1 hour (in the research sites) around the selected water



reservoir. A more detailed description of the methodology can be found in the following papers [3, 4, 5, 6]. This methodology is commonly used by the staff of the Agency for Nature Conservation and Landscape to map the occurrence of aquatic mollusc species. The nomenclature follows Horsák et al. [16]. The material is deposited in Kašovská collection (Ostrava – Poruba). Some individuals were returned to their original habitat immediately after the identification.

Ecoelements are presented according to [30, 26]. The tenth group consists of aquatic molluses, which are further divided into several basic and intermediate groups. The basic type, i.e. the group PD (PALUDICOLAE), is known as overgrown swamps and marshes, a group of associated PDT (periodic, overgrown marshy grounds) recurring types of wetlands. Other ecoelements occurring at the site are SG (STAGNICOLAE – species of larger and permanent lentic water bodies) and transient groups SG (RV) (RIVICOLAE – types of lotic water), SGRV, SG – PD, RV (SG), which are intermediate between the two above-mentioned groups (the abbreviations listed by priority).

Threat: NT – near threatened, LC – least concerned, VU – vulnerable, EN – endangered according to IUCN [17].

The determination was performed by Beran [4], Horsák et al. [16], Ložek [29]. The nomenclature follows the work by Horsák et al. [16].

Water parameters

Water sampling was carried out in 2010, once a month during the growing season (May–October). At each site, permanent sampling stations were selected. Sampling stations were located in the open water areas at a distance greater than 50 m from any inflow or outflow. Samples were collected 2.5 m from the shore at a depth of 0–20 cm into the sampling bottles (Bürkle). Temperature and oxygen saturation were measured (by oxygen sensor Hach sension 6) in the collected samples. Before the analysis, the samples were stored at a temperature of 10°C. The determined hydrochemical parameters are presented in Table 2. To compare the salinity expressed in different units, the conversion procedure of Pawlowicz [28] was applied.

Statistical analysis

Basic statistics were applied to describe the differences in the species richness and their relationship to abiotic factors (dissolved inorganic ions, pH), ecological groups and sites.

Parameter	Standard	Name		
pН	ČSN ISO 10523	Determination of pH in the waters by potentiometry		
total dissolved substances	ČSN EN 872	Determination of dissolved solids by gravimetric analysis		
chlorides	ČSN EN ISO 10304-1	Water quality – Determination of dissolved anions. Part 1: Determination of bromide, chloride, fluoride, nitrates, nitrites and phosphates		
calcium	ČSN ISO 6058	Water quality. Determination of calcium. Titrimetric method with EDTA		

Table 2. Standards of physico-chemical analysis of water parameters

Cluster analysis produced hierarchical clusters of items based on the Euclidean distance measures. Cluster analysis was performed by the UPGMA methods from the software MVSP 3.12. The statistics were used to assess the similarity between the sites in terms of all analysed physico-chemical parameters of water.

Since the Shapiro-Wilk test indicated that the data have a normal distribution, we used a parametric test in statistical analysis. For the correlation test between the malacocoenosis characteristics and the environmental variables, we used Pearson's Correlation Coefficient. To investigate whether the largest portion of mollusc fauna variation is correlated with environmental factors, the PCA method [32] was applied (from the software Canoco for Windows 4.5) [49]. The number of environmental variables in the multivariate analysis was reduced to parameters that were most strongly correlated with the main directions of quantitative and qualitative variation in the analysed group (Pearson's coefficient).

RESULTS

Cluster analysis of hydrochemical similarities between the sites split the analysed locations into 2 groups. The most significant difference defines the group with locations U Obalovny, Barbora and U cesty. These are flooded mine subsidences characterised by the values of salinity above 1000 mg·l⁻¹ (Fig. 2).

The group of flooded mine subsidences with salinity higher than 1000 mg·l⁻¹ (mentioned above) is characterised by significantly different abundance of *Potamopyrgus* antipodarum (J.E. Gray, 1843) (Fig. 3). There was no significant difference between the abundance of ecoelements, the number of species, the number of individuals and the Shannon and Evenness indices. The smallest number of species was found at the site with the highest and the lowest salinity (Solecká, Barbora, U Obalovny) (Table 3).

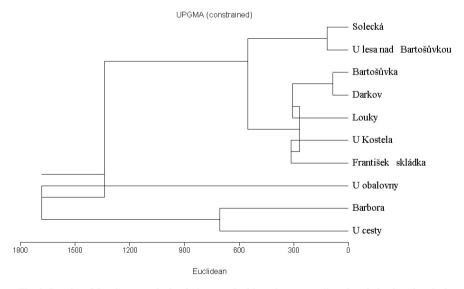


Fig. 2. Results of the cluster analysis of 10 research objects in respect all analysed physico-chemical parameters of water

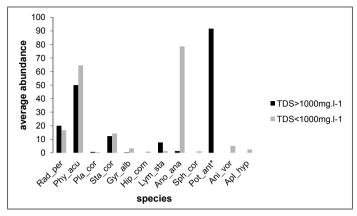


Fig. 3. Average abundance of species in the group of study plots with salinity higher than 1000 mg·l·l· (RL>1000 mg·l·l·) and in the group where salinity is lower (RL<1000 mg·l·l·). Species: Hip_com – Hippeutis complanatus (Linnaeus, 1758), Ana_ana – Anodonta anatina (Linnaeus, 1758), Ani_vor – Anisus vortex (Linnaeus, 1758), Sph_cor – Sphaerium corneum (Linnaeus, 1758), Apl_hyp – Aplexa hypnorum (Linnaeus, 1758), Pla_cor – Planorbarius corneus (Linnaeus, 1758), Lym_sta – Lymnea stagnalis (Linnaeus, 1758), Rad_per – Radix peregra (Linnaeus, 1758), Sta_cor – Stagnicola corvus (Gmelin, 1778), Phy_acu – Physella cf. acuta (Draparnaud, 1805), Gyr_alb – Gyraulus albus (O.F. Müller, 1774), Pot ant – Potamopyrgus antipodarum (Gray, 1843).

Table 3. Relationship between TDS (mg·l⁻¹), Shannon diversity index (Index and Evenness), the number of species (Num. Spec) and the number of individuals (Num. Ind) at each search objects

	TDS (mg·I-1)	Index	Evenness	Num. Spec.	Num. Ind
Solecká	127	0.739	0.673	3	33
U lesa nad Bartošůvkou	237	1.381	0.771	6	363
Louky	432	1.456	0.748	7	81
Bartošůvka	684	0.457	0.255	6	523
Darkov	728	1.419	0.792	6	141
František skládka	731	0.537	0.488	3	23
U Kostela	911	0.379	0.273	4	207
U cesty	1068	1.29	0.663	7	88
Barbora	1701	1.19	0.858	4	197
U Obalovny	1982	0.623	0.899	2	273

The correlation test between the hydrochemical parameters and the characteristics of the analysed malacocoenosis shows a strong relationship between the water salinity and the concentration of chlorides and the abundance of *Potamopyrgus antipodarum* (J.E. Gray, 1843). A significant correlation was found between salinity, concentration of chlorides and alien species (Table 4).

^{*} denotes species with significantly different abundance between these two groups of study objects (p <0.05)

	www.czasopisma.pan.pl	PAN	www.journals.pan.pl	_
94	KAMILAKAŠOVSKÁ ŁUKASZ PIERZCE	IAIA EDI	VTA SIERKA BARRARA STALMACHOV	Á

	TDS	chlorides	Pot_ant	alien
TDS	1	0.69*	0.9*	0.65*
chlorides	0.89*	1	0.85*	0.58*
Pot_ant	0.85*	0.90*	1	0.72*
alien	0.58*	0.65*	0.72*	1

Table 4. The result of correlation between environmental factors and malacocoenosis characteristics (*p <0.05)

The results of PCA analysis (Fig. 4) indicated that the salinity and concentration of chloride are positively correlated with the second and third ordination axes, which together explain 22% of the variance (Table 5). There was no significant correlation with the first ordination axis, which explains 65.3% of the variance. The abundance of *Potamopyrgus* antipodarum (J.E. Gray, 1843) had the strongest correlation with these water parameters. The number of species was negatively correlated with environmental factors.

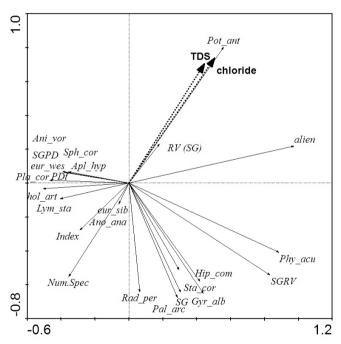


Fig. 4. PCA ordination graph – the correlation between patterns of malacocoenosis variation and concentration of chloride and water salinity (TDS). Species: Hip com – Hippeutis complanatus (Linnæus, 1758), Ana ana - Anodonta anatina (Linnaeus, 1758), Ani vor - Anisus vortex (Linnaeus, 1758), Sph. cor - Sphaerium corneum (Linnaeus, 1758), Apl hyp - Aplexa hypnorum (Linnaeus, 1758), Pla cor - Planorbarius corneus (Linnaeus, 1758), Lym sta – Lymnea stagnalis (Linnaeues, 1758), Rad per – Radix peregra (Linnaeus, 1758), Sta cor - Stagnicola corvus (Gmelin, 1778), Phy acu - Physella cf. acuta (Draparnaud, 1805), Gyr alb - Gyraulus albus (O.F.Müller, 1774), Pot_ant - Potamopyrgus antipodarum (Gray, 1843). Ecoelement groups: SGPD, PDt, RV (SG), SGRV, SG (for explanations see Methods).



Correlation Axis 1 Axis 2 Axis 3 Axis 4 -0.0954 chloride -0.0186 0.5063 0.7387 TDS -0.02880 4465 0.7043 -0.1383 Total variance Eigenvalues 0.653 0.22 0.098 0.022 1 Species-environment correlations 0.029 0.523 0.785 0.138 Cumulative percentage variance of species data 65.3 87.3 97.1 99.3 of species-environment relation 0.4 50 99.3 99.7 Sum of all eigenvalues 1 Sum of all canonical eigenvalues 0.122

Table 5. Result of multivariate PCA analysis

DISCUSSION

The fauna of aquatic molluscs in flooded mine subsidences is generally considered to be impoverished [2, 48]. Only 6 species were confirmed in England [1], 18 species in Upper Silesia (Poland) [47], although in the reservoirs located near the heaps — only 6 species were found (in Upper Silesia, Poland). Compared to natural, "species rich" aquatic reservoirs, more species were found for instance in the Bystřice — 26 [3].

As evidenced by the correlation analysis, the increasing salinity induced by the chloride concentration was responsible for the increasing abundance of alien species, including mostly *Potamopyrgus antipodarum* (J.E. Gray, 1843). This species has also significantly higher abundance in the group of flooded mine subsidences with the salinity above 1000 mg·l⁻¹. The results of PCA analysis indicated that the salinity affected by chlorides is not the main environmental factor affecting the variability of the mollusc community but has a considerable impact on the malacocoenosis. The multivariate analysis revealed that the concentration of chloride could also affect the biodiversity (a decreasing number of species and the Shannon index).

The latest findings about the effect of salinity on the biodiversity is summarised in the study by Kefford et al. [24]. The maximum number of mollusc species was found in the water with salinity 640–998 mg·l¹ and it declined in a statistically significant way in the waters with higher and lower salinity. Kefford and Nugegoda [22] suggest that salinity of 337–670 mg·l¹ is conducive to species richness. Our study produced very similar results in terms of species abundance. Table 3 shows that there are different responses on the species level. There were no statistically significant differences between the range of salinity and the number of species, but a decreasing number of species was observed with the lowest and the highest value of salinity. According to these results, the optimum salinity for the species-rich malacocoenosis development is within the range of 200–1100 mg·l¹. Piscart et al. [38] suggested that the intermediate salinity levels may be conducive to both salt sensitive and salt tolerant species in accordance with the intermediate disturbance hypothesis of Connell [8]. This hypothesis assumes that in



habitats with low salinity, salt tolerant species tend to be excluded from the competition. At a high salinity level, salt sensitive species would be excluded by salinity stress. While at the intermediate salinity levels, both salt sensitive and salt tolerant species can coexist. The minimum number of species was found at the site with the highest salinity (2 species in the U obalovny reservoir, cca 1900 mg·l¹). They were alien species (*Potamopyrgus antipodarum* (J.E. Gray, 1843), *Physella* cf. *acuta* (Draparnaud, 1805) spreading to newly created reservoirs in central Europe (such as former sandpits, mine subsidences etc.) These species have a wide ecological amplitude and presumably tend to be good competitors in higher salinity and they are inhibiting the development of other aquatic mollusc species. The absence of native species in this reservoir could also be caused by salinity stress.

Sublethal laboratory experiments [12, 16, 22] have demonstrated that freshwater gastropods have their physiological optimum at the intermediate salinity that reduced the growth both at lower and higher salinity, and which is reflected in the decreasing numbers of individuals. Our study has proved, however, that this also depends on mollusc species, because some of them, e.g. *Potamopyrgus antipodarum* (J.E. Gray, 1843) and *Physella* cf. *acuta* (Draparnaud, 1805) are able to adapt to these conditions and even prefer waters with a very high content of dissolved inorganic components (TDS). The presence of these species could explain why we did not observe a decreasing number of individuals with the increasing salinity. These species can be considered as potential bioindicators of the increasing salinisation and its negative effects on fresh water biota. The usefulness of *Potamopyrgus antipodarum* (J.E. Gray, 1843) as a bioindicator is confirmed by a significant correlation with the salinity and significantly higher abundance in the group of flooded mine subsidences with a broader salinity range.

We partly agree with the statements of Kefford et al. [21, 23, 24], but it is also important to allow for the fact that we cannot evaluate molluscs only as a group, but also as individuals.

CONCLUSIONS

This study shows that the increasing salinity affects the species composition of molluscs and may affect the biodiversity of this group. We conclude that the number of individuals per species with a wide ecological amplitude is increasing with the increasing salinity, and the abundance of *Potamopyrgus antipodarum* (J.E. Gray, 1843) can be considered as a potential bioindicator of the negative effect of salinisation on aquatic biota.

The data obtained during this study are, however, only the first step in recognising this problem in the Czech Republic.

REFERENCES

- Adams, J. & Robin, H., (1988). The fauna of mining subsidence pools in Northumberland, Transactions of the Natural History Society of Northumberland, Durham, and Newcastle-upon-Tyne, 55, 28–38.
- [2] Australian and New Zealand Environmental and Conservation Council (ANZECC) and Agricultural and Resource Management Council of Australia and New Zealand (ARMCANZ), (2000). National Water Quality Management Strategy, The Australian and New Zealand Guidelines for Fresh and Marine Water Quality, Paper No. 4 – Volume 1 Chapter 3, 3.5–4. Canberra, Australia: Department of the Environment and Heritage.



- [3] Beran, L. (1998). Vodní měkkýši ČR. 1. vydání, Metodika Českého svazu ochránců přírody č. 17, Vlašim: ZO ČSOP Vlašim, (pp. 113).
- [4] Beran, L. (2002). Vodní měkkýši České republiky rozšíření a jeho změny, stanoviště, šíření, ohrožení a ochrana, červený seznam. [Aquatic molluscs of the Czech Republic distribution and its changes, habitats, dispersal, threat and protection, Red List], Sborník přírodovědného klubu v Uh. Hradišti, Supplementum 10, (pp. 258).
- [5] Beran, L. (2010). Vodní měkkýši bývalého lomu Chabařovice v severních Čechách [Aquatic molluscs of the former quarry Chabařovice in Northern Bohemia (Czech Republic)], Malacologica Bohemoslovaca, 9, 26–32.
- [6] Beran, L. (2011). Příspěvek k poznání vodních měkkýšů evropsky významné lokality Bystřice se zaměřením na populaci velevruba tupého (*Unio crassus*). [A contribution to the knowledge of aquatic molluscs of the Bystřice SCI focused on the population of *Unio crassus*], *Malacologica Bohemoslovaca*, 10, 10–17.
- [7] Berezina, N.A. (2003). Tolerance of freshwater invertebrates to changes in water salinity, Rus J Ecol 34, 261–266.
- [8] Connell, J.H. (1978). Diversity in tropical rain forests and coral reefs. Science, 199, 1302–1309.
- [9] Chełmicki, W. (2002). Woda zasoby, degradacja, ochrona. Wydawnictwo naukowe PWN. Warszawa 2002.
- [10] Clark, T.M., Flis, B.J. & Remold, S.K. (2004). Differences in the effects of salinity on larval growth and developmental programs of a freshwater and a euryhaline mosquito species (Insecta: Diptera, Culcidae), *The Journal of Experimental Biology*, 207, 2289–2295.
- [11] Dodson, S.I. (2001). Zooplankton communities of restored depressional wetlands in Wisconsin USA. Wetlands, 21, 292–300.
- [12] Duncan, A. (1966). The oxygen consumption of Potamopyrgus jenkinsi (Prosobranchiata) in different temperatures and salinities, *Verhandlungen Internacionale Vereiningung für Theoretische und Angewandte Limnologie*, 16, 1739–1751.
- [13] Dunlop, J., McGregor, G. & Horrigan, N. (2005). Potential impacts of salinity and turbidity in riverine ecosystems. National Action Plant for Salinity and Water Quality. WQ06 Technical Report. QNRM05523, ISBN 1741720788.
- [14] Dunlop, J., Horrigan, N., McGregor, G., Kefford B.J., Choy, S. & Prasad, R. (2007). Effect of spatial variation on salinity tolerance of macroinvertebrates in Eastern Australia and implications for ecosystem protection trigger values. *Environmental Pollution*, DOI: 10.1016/j.envpol.2007.03.020.
- [15] Hart, B.T., Bailey, P., Edwards, R., Hortle, K., James, K. & McMahon, A. (1991). A review of the salt sensitivity of the Australian freshwater biota, *Hydrbiologia* 210, 105–144.
- [16] Horsák, M., Juřičková, L., Beran, L., Čejka, T. & Dvořák, L. (2010). Komentovaný seznam měkkýšů zjištěných ve volné přírodě České a Slovenské republiky. [Annotated list of mollusc species recorded outdoors in the Czech and Slovak Republics], *Malacologica Bohemoslovaca*, Suppl. 1: 1–37.
- [17] IUCN. (2001). IUCN Red List Categories and Criteria: Version 3.1. IUCN Species Survival Commission. IUCN, Gland, Switzerland and Cambridge, UK.
- [18] Jacobsen, R. & Forbes, V.E. (1997). Clonal variation in life history trans and feeding rates in the gastropod, Potamopyrgus antipodarum: performance across salinity gradient. *Functional Ecology*, 11, 260–267.
- [19] James, K.R., Cant, B. & Ryan., T. (2003). Response of freshwater biota to risk salinity levels and implications for saline water management: a review. *Australian Journal of Botany*, 51, 703–713.
- [20] Jankowski, A.T. & Molenda, T. (2007). Antropogeniczne środowiska wodne na Górnym Śląsku cz.4. Środowiska powierzchniowe – zbiorniki zapadliskowe i w nieckach osiadań. *Przyroda Górnego Śląska*, 48, 10–11.
- [21] Kefford, B.J., Papas, P.J. & Nugegoda, D. (2003). Relative salinity tolerance of macroinvertebrates from the Baron River, Victoria, Australia, *Marine & Freshwater Research*, 54, 755–765.
- [22] Kefford, B.J. & Nugegoda, D. (2005). No evidence for a critical salinity threshold for growth and reproduction in the freshwater snail Physa acuta. *Environmental Pollution*, 134, 377–383.
- [23] Kefford, B.J., Palmer, C.G. & Nugegoda, D. (2005). Relative salinity tolerance of freshwater macroinvertebrates from the south-east Eastern Cape, South Africa compared with the Baron Catchment, Victoria, Australia. *Marine & Freshwater Research*, 56, 163–171.
- [24] Kefford, B.J., Marchant, R., Schafer, R.B., Matzeling, L., Dunlop, J.E., Choy, S.C. & Goonan, P. (2011). The definition of species richness used by species sensitivity distributions approximates observed effects of salinity on stream macroinvertebrates. *Environmental Pollution*, 159, 302–310.



- [25] Konečná, E. (2007). Eutrofizace poklesových kotlin. VŠB-Technická univerzita Ostrava. Disertační práce. Ostrava.
- [26] Lisický, J.M. (1991). Mollusca Slovenska. Bratislava: Veda, 199 (pp. 1340).
- [27] Lewin, I. & Smoliński, A. (2006). Rare and vulnerable species in the mollusc communities in the mining subsidence reservoirs of an industrial area (The Katowicka Upland, Upper Silesia, Southern Poland). *Limnologica*, 36, 181–191.
- [28] Pawlowicz, R. (2008). Calculating the conductivity of natural waters, *Limnology and Oceanography: Methods*, 6, 489–501.
- [29] Ložek, V. (1956). Klíč k určování československých měkkýšů SAV. Bratislava (pp. 437).
- [30] Ložek, V. (2005). Suchozemští měkkýši jako ukazatele biodiverzity. In Vačkář, D. (Ed.), Ukazatele změn biodiverzity. Praha: Academia (pp. 262–273).
- [31] Marshall, N.A. & Bailey, P.C.E. (2004). Impact of secondary salinization on freshwater ecosystems: effect of constraining, experimental, short-term releases of saline wastewater on macroinvertebrates in lowland stream, *Marine & Freshwater Research*, 55, 509–523.
- [32] Meglen, R.R. (1992). Examining large databases: A chemometric approach using principal component analysis. *Marine Chemistry*, 39, 217–237.
- [33] Muschal, M. (2006). Assessment of risk to aquatic biota from elevated salinity A case study from the Hunter River, *Australia Journal of Environmental Management*, 79, 266–278.
- [34] Nielsen, D.L, Brock, M.A., Rees, G.N. & Baldwin, D.S. (2003). Effects of increasing salinity on freshwater ecosystems in Australia, Australian Journal of Botany, 51, 6, 655–665.
- [35] Pertile, E. (2007). Hydrochemie zvodnělých poklesových kotlin ve vymezeném území Karvinska. Vysoká škola báňská – Technická univerzita Ostrava. Hornicko-geologická fakulta. Disertační práce. Ostrava.
- [36] Piscart, C., Moreteau, J.-C. & Beisel, J.-N. (2005). Biodiversity and Structure of macroinvertebrate communities along a small permanent salinity gradient, Muerthe River, France, *Hydrobiologia*, 551, 227–236.
- [37] Piscart, C., Moreteau, J.-C. & Beisel, J.-N. (2006a). Salinization consequence in running waters: use of a sentinel substráte as a bioassessment method. *Journal of the North American Benthological Society*, 25, 477–486
- [38] Piscart, C., Moreteau, J.-C. & Beisel, J.-N. (2006b). Monitoring ganges in freshwater macroinvertebrate communities along a salinity gradient using artificial substrates. *Environmental Monitoring and Assessment*, 116, 529–542.
- [39] Piscart, C., Kefford, B.J. & Beisel, J.N. (2011). Are tolerance of non-native macroinvertebrates in France an indicator of potential for their translocation in a new area? *Limnologica*, 41, 107–112.
- [40] Peck, A.J. (1978). Salinization of non-irrigated soils and associated stress: a review. Australian Journal of Soil Research, 16, 157–168.
- [41] Quitte, E. (1971). Klimatické oblasti Československa. Climatic regions of Czechoslovakia. Studia geographica, 16, 1–47.
- [42] Stalmachová, B. (2001). Iniciace přírodních ekosystémů poddolované krajiny pro process obnovy území Karvinska. MŽP VaV/640/1/01. MS VŠB-TU, Ostrava.
- [43] Raclavská, H. & Škrobánková, H. (2007). Salinita vod poklesových kotlin v oblasti OKR. In Recyklace odpadů XI. ISBN 978-80-248-1597-8 (pp. 151–155).
- [44] Rzętała, M. (1998). Zróżnicowanie występowania sztucznych zbiorników wodnych na obszarze Wyżyny Katowickiej, Geographia. Studia et dissertationes, 22, 53–67. Prace Naukowe Uniwersytetu Śląskiego w Katowicach Nr 1723. Uniwersytet Śląski 1998.
- [45] Schulz, C.-J. (1998). Desalinization of running waters. I. Effects of desalinization on the bacterio-and viroplankton on the running waters of a creek in Northern Thuringia (Germany), *Limnologica*, 28, 367–376.
- [46] Stalmachová, B. et al. (2003). Strategie obnovy hornické krajiny. Technická univerzita Ostrava, Hornicko-geologická fakulta. Ostrava.
- [47] Strzelec, M. (1993). Ślimaki (Gastropoda) antropogenicznych środowisk wodnych Wyżyny Śląskiej. Prace naukowe Uniwersytetu Śląskiego Nr 1358, Katowice (pp. 104).
- [48] Strzelec, M. & Serafiński, W. (2004). Biologia i ekologia ślimaków w zbiornikach antropogenicznych. Centrum dziedzictwa przyrody Górnego Śląska (pp. 90).
- [49] Ter Braak, C.J.F. & Šmilauer, P. (2002). CANOCO Reference Manual and CanoDraw for Windows User's Guide. Software for Canonical Community Ordination (vision 4.5). Biometris, Wageningen and České Budějovice.



- [50] Williams, W.D., Taaffe, R.G. & Boulton, A.J. (1991). Longitudinal distribution of macroinvertebrates in two rivers subjekt to salinization, *Hydrobiologia*, 210, 151–160.
- [51] Wood, W.E., (1924). Increase of salt in soil and stress following the destruction of the native vegetation, Journal of Royal Society of Western Australia, 10, 35–47.
- [52] Zalizniak, L., Kefford, B.J., Nugegoda, D. (2009a). Effects of different ionic composition on surfoval and growth of Physa acuta, *Aquatic Ecology*, 43, 145–156.
- [53] Zalizniak, L., Kefford, B.J. & Nugegoda, D. (2009b). Effects of pH on salinity tolerance of selected freshwater invertebrates, *Aquatic Ecology*, 43, 135–144.

WPŁYW ZRÓŻNICOWANIA ZASOLENIA WÓD ZBIORNIKÓW W NIECKACH OSIADANIA NA FAUNĘ MIĘCZAKÓW (KARWINA, CZECHY)

W artykule przedstawiono reakcję wodnych gatunków mięczaków (*Mollusca*), jako grupy modelowej, na zasolenie wód zbiorników powstałych w nieckach osiadania rejonu Karwiny (Czechy). Analizę występowania wodnych gatunków mięczaków przeprowadzono w obrębie 10 obiektów. Wody badanych zbiorników tworzyły gradient zasolenia w zakresie od <500 do >1000 mg·l·l. W ich obrębie stwierdzono występowanie łącznie 12 gatunków wodnych mięczaków, w tym jednego gatunku, który uznano za potencjalny indykator znacznego zasolenia zbiorników. Wyniki analizy statystycznej wykazały istotną pozytywną zależność między zawartością rozpuszczonych substancji nieorganicznych i występowaniem gatunku *Potamopyrgus antipodarum* (J.E. Gray, 1843). Wykazano, że gradient zasolenia w istotny sposób wpływa na skład gatunkowy fauny mięczaków, kształtujących się w zbiornikach w nieckach osiadania oraz mieć wpływa na bioróżnorodność tej grupy.