



vol. 37, no. 1, pp. 23–48, 2016 ک^{هری}

doi: 10.1515/popore-2016-0005

Sedimentary environment, lithostratigraphy and dating of sediment sequences from Arctic lakes Revvatnet and Svartvatnet in Hornsund, Svalbard

Antti E.K. OJALA^{1*}, Laura ARPPE², Tomi P. LUOTO^{3,4}, Lukas WACKER⁵, Eija KURKI², Marek ZAJĄCZKOWSKI⁶, Joanna PAWŁOWSKA⁶, Mateusz DAMRAT^{7,8} and Mimmi OKSMAN³

¹ Geological Survey of Finland, P.O.Box 96, 02150 Espoo, Finland <antti.ojala@gtk.fi>

² Laboratory of Chronology, Finnish Museum of Natural History – LUOMUS, P.O.Box 64, 00014 University of Helsinki, Finland <laura.arppe@helsinki.fi>

³ Department of Geosciences and Geography, P.O.Box 64, 00014 University of Helsinki, Finland <tomi.luoto@helsinki.fi> <minmi.oksman@helsinki.fi>

> ⁴ Department of Biological and Environmental Science, Survontie 9C, 40500 University of Jyvaskyla, Finland

⁵ ETH Zurich, Department of Physics, Otto-Stern-Weg 5, 8093 Zurich, Switzerland <wacker@phys.ethz.ch>

⁶ Instytut Oceanologii, Polska Akademia Nauk, pl. Powstańców Warszawy 55, 81-712 Sopot, Poland <trapper@iopan.pl> <pawlowska@iopan.gda.pl>

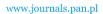
⁷ Państwowy Instytut Geologiczny – Państwowy Instytut Badawczy, Oddział Geologii Morza, ul. Kościerska 5, 80-328 Gdańsk, Poland

> ⁸ Instytut Nauk Geologicznych, Uniwersytet Jagielloński, ul. Oleandry 2a, 30-063 Kraków, Poland

> > * corresponding author

Abstract: The sedimentary environment, sediment characteristics and age-depth models of sediment sequences from Arctic lakes Revvatnet and Svartvatnet, located near the Polish Polar Station in Hornsund, southern Svalbard (77°N), were studied with a view to establishing a basis for paleolimnological climate and environmental reconstructions. The results indicate that catchment-to-lake hydroclimatic processes probably affect the transportation, distribution and accumulation of sediments in different parts of lakes Revvatnet and Svartvatnet. Locations with continuous and essentially stable sedimentary environments were found in both lakes between water depths of 9 and 26 m. We used several different dating techniques, including ¹³⁷Cs, ²¹⁰Pb, AMS ¹⁴C, and paleomagnetic dating, to provide accurate and secured sediment chronologies. A recovered sequence from the northern basin of Revvatnet spans more than one thousand years long with laminated stratigraphy in the upper part of the sediment. Based on AMS ¹⁴C dates, it is possible to suppose that Revvatnet

Pol. Polar Res. 37 (1): 23-48, 2016





basin was not occupied by a valley glacier during the Little Ice Age. The dates were supported by ¹³⁷Cs chronologies, but not confirmed with other independent dating methods that extent beyond the last 50 years. A sedimentary sequence from the northern basin of Svartvatnet provides a potential archive for the study of climate and environmental change for the last *ca*. 5000 years. Based on the stratigraphy and a Bayesian age-depth model of AMS ¹⁴C and paleosecular variation (PSV) dates, the recovered sediment sections represent a continuous and stable sedimentation for the latter half of the Holocene.

Key words: Arctic, Svalbard, Hornsun, Revvatnet, Svartvatnetd, sediment, stratigraphy, Holocene.

Introduction

Lake sediments are sensitive archives for the study of climate and environmental change. In lacustrine sedimentation, the quality and quantity of particles settling onto a lake bottom are driven by many interacting factors and dynamic processes within lakes and in their catchment areas (e.g. Håkansson and Jansson 1983). For example, sediment deposition is influenced by climate parameters affecting both the seasonal runoff via the delivery of catchment-derived allochthonous material and the limnology of the basin (e.g. Håkansson and Jansson 1983). Sediment records hold potential for paleoenvironmental studies in regions where other climate proxy records are scarce or unavailable, and can contribute to a richer understanding of the past environment when combined with other proxy records (Lamoureux 2012). High-latitude lakes have been of particular interest during recent decades, because Arctic regions are most severely impacted by the ongoing climate change (e.g. Serreze and Barry 2011), Arctic lakes maintain sensitive ecosystems, and because they lie in a pristine environment compared to lakes that are located in inhabited areas (e.g. Kaufman et al. 2009; Carey and Zimmerman 2014). Therefore, studies on Arctic lakes also allow us to understand the potential impacts of climate change and provide valuable insights into the consequences of climate change in the lacustrine environment (Vincent 2009).

A comprehensive understanding of the lacustrine sedimentary environment, changing landscapes, limnology, and catchment-to-lake hydroclimatic characteristics are important prerequisites for the use of paleolimnological proxies to infer the past climate and environmental changes. This type of information is often lacking or very scarce in Arctic lakes, and even bathymetric maps are often unavailable. In recent years, however, a number of process studies have been conducted on Arctic settings to enhance understanding of lacustrine sedimentary systems and to facilitate the crucially important selection of suitable coring locations and interpretation of paleolimnological data (*e.g.* Cockburn and Lamoureux 2008). Another important aspect of the paleolimnological approach is the accuracy of dating of the studied sedimentary records. As stated by Birks (2008), the chronology is the single most critical problem in establishing the temporal and spatial patterns of



Sedimentary environment of Arctic lakes in Hornsund

Holocene climate changes, which particularly applies when aiming at multi-proxy regional- to global-scale climate reconstructions (*e.g.* Kaufman *et al.* 2009; Shi *et al.* 2013). Recent studies have demonstrated that with the use of multiple dating methods, thorough evaluation of the potential strengths and deficiencies of dates and reporting of the age uncertainties and dating error estimates, it is possible to achieve well-established sediment chronologies and accurate age-depth models for individual sequences (*e.g.* Ojala *et al.* 2012; Brauer *et al.* 2014).

This paper reports the sedimentary environment, sediment characteristics and age-depth models of selected sediment sequences from two Arctic lakes, Revvatnet and Svartvatnet, located near the Polish Polar Station in Hornsund, southern Svalbard. The present work is part of a larger project where the quantitative reconstruction of climate changes and the evolution and interactions of ocean-atmosphere circulation patterns will be constructed in the high Arctic Svalbard during the Holocene. The present work focuses on geology, sedimentology and dating of sediment sequences from Revvatnet and Svartvatnet to provide a basis for future paleoclimatic reconstructions based on fossil chironomid (Diptera: Chironomidae) assemblages (Luoto *et al.* 2014), the oxygen isotope composition ($\delta^{18}O_{chir}$) of their head capsules, and sediment palmitic acid δD values (e.g. Huang et al. 2002; Wooller 2008; Verbruggen et al. 2010). We assess the modern setting of the lacustrine sites and their catchment areas, evaluate their current hydroclimatic nature with sediment trapping and CTD measurements, describe their sediment lithostratigraphy, and discuss of results from multiple datings that are based on ¹³⁷Cs, ²¹⁰Pb, AMS ¹⁴C, and paleosecular variation (PSV).

Study sites

The study lakes Revvatnet (77.022°N, 15.368°E) and Svartvatnet (76.895°N, 15.676°E) are respectively located 5 km northwest and 12 km south of the Hornsund Polish Polar Station (Fig. 1). The study area is situated at the northernmost reach of the warmer North Atlantic current before it enters the Arctic Ocean and continues as the warm Atlantic layer below the cold surface waters (Rasmussen *et al.* 2007). The Polar Front develops between these water masses (Majewski *et al.* 2009). The climate in the area is typical for the Atlantic Arctic region, with the extensive influence of the seasonal sea surface temperatures and sea ice extensions. The annual mean of temperature (according to AD 1979–2009 statistics, Hornsund) is -4.3°C, the coldest months being December to March (-9.5 to -10.9°C), and the warmest July or August (+4.1 to 4.4°C). An increasing trend of 2–3°C in annual and seasonal temperatures has occurred at Hornsund Station since AD 1979 (Marsz 2013). The annual precipitation varies between 230 and 635 mm, the mean being 434 mm, of which *ca.* 44% occurs as rain or drizzle, 30% as snow and 26% as their mixed form. August, September, and October are the months with the highest atmospheric precipitation







Antti E.K. Ojala et al.

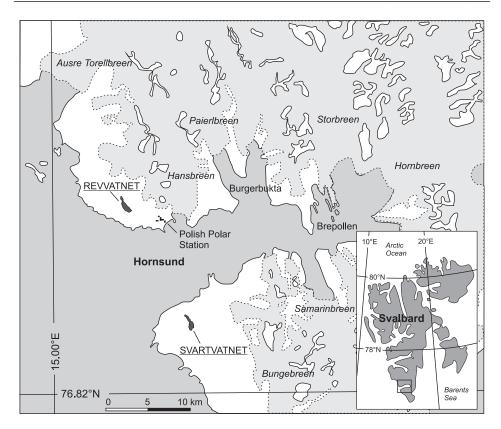


Fig. 1. Map of the Hornsund area in southern Svalbard. The study lakes Revvatnet and Svartvatnet are located some 15 km apart on the southern and northern sides of Hornsund.

(50–70 mm per month). Precipitation is heavily dependent on the atmospheric circulation, and the highest diurnal precipitation typically occurs during the advection of warm and moist air from the southwestern sector (Łupikasza 2013). The total annual precipitation has shifted less than temperature during the last 30 years, although the proportion of snow precipitation has evidently decreased, and the duration of the winter snow cover has become shorter (Marsz and Styszyńska 2013).

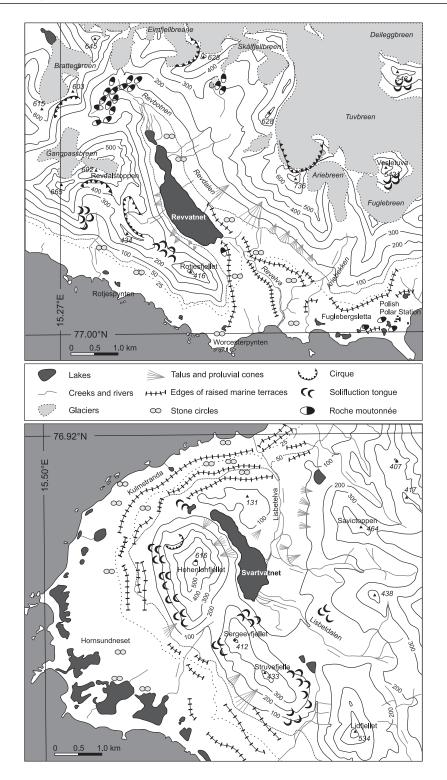
The studied lakes Revvatnet and Svartvatnet are ice-covered for a period of 9 to 10 months each year, and usually open from mid-July to the end of September. The catchment of the lakes is not human-influenced and much of the natural vegetation is intact. The landscape is covered by snow and ice for most of the year and its biozone is characteristic for Arctic tundra and the polar desert (*e.g.* Callaghan *et al.* 2005). The hydrology of the studied lakes is driven by a network of streams that originate from highly seasonal melting of ice and snow in the mountain areas.

Fig. 2. The main geomorphological characteristics of Revvatnet (upper) and Svartvatnet (lower) → catchment areas. The Polish Polar Station on Fugbergsletta is indicated in the south-eastern corner of the upper map.





Sedimentary environment of Arctic lakes in Hornsund







Antti E.K. Ojala et al.

Revvatnet is a dam lake composed of two pools of which the southern one forms the main basin (Fig. 2). There is also a third pool in north that is separated from these two for most of the time. Lake Revvatnet lies at an elevation of 30 m a.s.l. and has an area of about 0.9 km². A network of streams supply the lake from Revbotnen in the north, and smaller creeks also enter the lake from the east and west. According to Karczemski *et al.* (1981), the lake is an overflow type. There is one southeastern outlet stream, Revelva, that runs through the plain of Fuglebergs-letta and enters the sea in Hornsund, about 2 km downstream. The oligotrophic lake has a pH of 7.6, a water color of 0 CPU, a conductivity of 30 μ S cm⁻¹ and total dissolved solids (TDS) of 10 mg l⁻¹ in the surface water of the main basin sampled at the end of June 2013.

Svartvatnet lies at an elevation of 63 m a.s.l. (Gullestad and Klementsen 1997) and has an area of about 0.8 km² (Fig. 2). The lake is supplied by snow melt water from higher altitudes that runs into the southern basin from Lisbetdalen via a set of shallow creeks. There is one eastern outlet stream, Lisbetelva, which has a gentle slope and shallow pools close to the basin. Further away towards the north, the Lisbetelva drops more steeply before entering the Hornsund about 3 km from the lake. Svartvatnet is an oligotrophic lake with a (June 2013) surface water pH of 7.2, color 0 CPU, conductivity 50 µS cm⁻¹ and TDS 20 mg l⁻¹.

The geomorphology of the valleys where the study lakes are located is characterized by many typical features of the periglacial landscape, such as glacial cirque, stone circles and solifluction tongues (Karczewski et al. 1981; Karczewski 1984). Talus formations and proluvial cones are typical for the steep mountain slopes that surround these lakes. Distinct outwash routes and the related coarse--grained deposits characterize the area south of Revvatnet (Karczewski et al. 1981). Some of these routes cut through the edges of lower-lying (4.5–6 m a.s.l) marine terraces that are primarily southwest oriented. In general, the edges of raised marine terraces are typical features of both study sites, and they typically appear between 10 and 70 m a.s.l. The area north of Svartvatnet is basically composed entirely of plains and edges of ancient marine terraces (Fig. 2). The shoreline formations at about 25 m a.s.l. represent the early-Holocene sea level ca. 10,000 yrs BP (Birkenmajer and Olsson 1970; Forman et al. 2004). The edges and raised marine terraces at 8-12 m a.s.l. near Svartvatnet are related to Sørkapp Land deglaciation, whereas relict sediments found in marine beaches at 40–70 m a.s.l. have been TL dated to 50–70 ka BP by Pekala (1989).

From a geological perspective, the study lakes can be regarded as glacial lakes formed in valleys by the scouring action and erosion of glaciers. The glacier-interglacial history of the Arctic Ocean has been reviewed in *e.g.* Svendsen *et al.* (2004) and Jakobsson *et al.* (2014). The relief of their drainage area and the location of lacustrine basins in valleys have a fundamental influence on the evolution of lakes with regards to valley glacier occupation and re-advances, seasonal hydrology, and many physical processes of sedimentation, such as the transportation and settling of parti-



Sedimentary environment of Arctic lakes in Hornsund

cles in the lacustrine environment. There are several side hanging valleys with glaciers near Revvatnet, such as Eimfjellbreane, Gangsbreen, and Skålfjellbreen, whereas with Svartvatnet, the closest active valley glacier (Gåsbreen) occupies a valley about 5 km east of the lake and on the other side of Saviètoppen. Based on geomorphological evidence, Karczewski *et al.* (1981) proposed that a glacier advance occurred in Revdalen *ca.* 2400 yrs BP covering the entire Revvatnet basin. Then, about 2000 years later, during the Little Ice Age (LIA), the area was glaciated again, but this time covering only the northern part of the Revvatnet basin. No geomorphological evidence exists or has been presented from Lisbetdalen that would suggest covering of the Svartvatnet by a valley glacier during the late Holocene. Glacial sediments in Lisbetdalen were formed by a valley glacier during the middle and late Sørkapp Land glaciation and have been thermoluminescence (TL) dated to 22 to 47 ka BP by Butrym *et al.* (1987) and Lindner and Marks (1993).

Methods

Fieldwork at lakes Revvatnet and Svartvatnet was performed during the summer of 2013. The survey began with echo sounding of the lakes for bathymetry in order to select suitable locations for surface cores and long core sediment samples. Depths were measured with a Garmin 276c GPS equipped with a 50/200 kHz GSD 21 sonar, and altogether *ca.* 450 and 200 points were recorded for lakes Revvatnet and Svartvatnet, respectively. The Kriging method, which uses a weighted average of neighboring points, was applied for interpolation of bathymetric curves from point data.

Water-column temperature and turbidity were measured at anchored stations with a CTD Sensordata SD 204 equipped with a Seapoint turbidity meter emitting light at 880 nm at scattering angles of 15–150°. The CTD measurements were made at 1-s intervals equivalent to 3–4 measurements per meter. The data on water turbidity are presented in formazin turbidity units (FTU).

Double cylindrical sediment traps with an opening of 6 cm and lengths of 0.6 m installed on the gimbaled frame were anchored 2 m above the lake bottom. The sedimentation rate from suspension (SR) in Revvatnet was measured for nine days from July 17–26 2013. The collected sediment was vacuum-filtered onto pre-weighed filters (MN GF5 with 0.4-µm openings). The filters were dried at 60°C for 24 h, weighed to determine the dry mass of sediment, combusted at 450°C for 24 h, and then re-weighed to obtain the organic matter mass from weight loss.

Coring of the sediment sequences was carried out with a light piston corer operated with a series of 2-m-long rigid aluminum rods (long cores) (Putkinen and Saarelainen 1998) and with a Kajak corer (surface sediment) (Renberg 1991). Altogether, 18 sediment cores were collected from Revvatnet and 7 from Svartvatnet (Table 1, Fig. 3). The recovery of longer cores was targeted to areas that were con-





Table 1

SV1 12.3 kajak 0-21 SV2 24 kajak 0-42 SV3 12.3 kajak 0-23 SV4A 12.3 light pistoncorer 0-120 u SV4B 12.3 light pistoncorer 0-149 L, S, N	Analysis* Cs	
SV2 24 kajak 0-42 SV3 12.3 kajak 0-23 SV4A 12.3 light pistoncorer 0-120 u SV4B 12.3 light pistoncorer 0-149 L, S, N	Cs	
SV3 12.3 kajak 0-23 SV4A 12.3 light pistoncorer 0-120 u SV4B 12.3 light pistoncorer 0-149 L, S, M		
SV4A12.3light pistoncorer0–120 ι SV4B12.3light pistoncorer0–149L, S, N	Cs	
SV4B12.3light pistoncorer0–149L, S, M	Cs	
	unopened	
SV4C 12.3 light nistoncorer 0–163 S CH	/M, P, PA, Cs	
SVIC 12.5 light pistoneorer 0–105 S, Ch	, O, Cs, Pb, C	
SV5 22.7 light pistoncorer 0–59	_	
RE1 26.6 kajak 0-6.5	L, S, Cs	
RE2 25.3 kajak 0–30	L, S, Cs	
RE3 25.3 kajak 0–34	L, S, Cs	
RE4 9.7 light pistoncorer 0–10	L, S, Cs	
RE5 17.4 light pistoncorer 0–53 <i>i</i>	unopened	
RE6 13.4 light pistoncorer 0–103 <i>i</i>	unopened	
RE7 13.5 light pistoncorer 0–85 <i>i</i>	unopened	
RE8 9.5 light pistoncorer 0–131 S,	S, CH, Cs, O	
RE9 9.5 light pistoncorer 0–110 L	, S, Cs, C	
RE10 7.5 kajak 0–5	L, S	
RE11 10.3 kajak 0–5	L, S	
RE12 17.8 kajak 0–5	L, S	
RE13 9.8 kajak 0–5	L, S	
RE14 4.6 kajak 0–5	L, S	
RE15 13.5 kajak 0–5	L, S	
RE16 6.3 kajak 0–5	L, S	
RE17 9.5 kajak 0–5	L, S	
RE18 4.9 kajak 0–5	L, S	

The analyses undertaken from different cores from lakes Revvatnet and Svartvatnet in the present study

L = LOI, S = susceptibility (sensor), MM = mineral magnetism, CH = chironomids, $O = \delta^{18}O_{chir}$, P = palmitic acid δD , PA = paleomagnetism, Cs = ¹³⁷Cs, Pb = ²¹⁰Pb, C = AMS ¹⁴C.

sidered to maintain stable and continuous sedimentation and that had a water depth of between 10-15 m. Two to three parallel sets of piston cores were taken from these primary coring locations to duplicate the sediment stratigraphy and to collect a sufficient amount of material for multiproxy paleolimnological studies and dating of the sequences. Of these, only sediment stratigraphy, its physical parameters and results from datings are presented here. Surface sediment samples taken with the Kajak corer were split into 1 cm thick sections in the field, while longer piston cores were carefully sealed and transported to a sediment laboratory for further processing and analysis.

The sediment cores were opened in the laboratory, their surfaces were cleaned and they were described in detail for sediment stratigraphy and components (Troell-



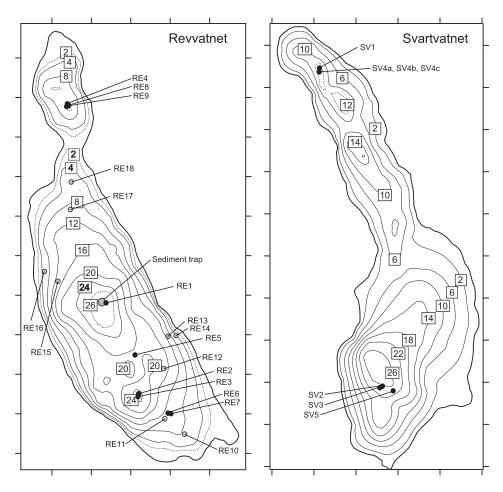


Fig. 3. Bathymetric map (in meters) of Revvatnet (left) and Svartvatnet (right) with the locations of the investigated cores and position of the sediment trap. Tick marks outside the map are placed at 100 m intervals.

-Smith 1955). The cores were logged for magnetic susceptibility with a Bartington MS2E1 surface-scanning sensor at 1 cm resolution, and selected cores were subsampled for loss on ignition (LOI) at 1 cm resolution (+550°C for 2 hours) (see Table 1; Håkansson and Jansson 1983).

Core SV4B from Svartvatnet was continuously sampled for paleo- and mineral magnetic measurements at 2.5-cm resolution using standard 7 cm³ polystyrene cubes. Sample cubes were first measured for magnetic susceptibility using a KLY-2 (Geofizika Brno) susceptibility bridge. Following this, natural remanent magnetization (NRM) was measured at the Geological Survey of Finland with a 2G Enterprises SRM-755-4K tri-axial SQUID magnetometer. All samples were then demagnetized along three axes with a 20 mT peak alternating field (AF) to remove possible viscous magnetization, except samples 5, 15, 25, 35, and 44 (repre-





Antti E.K. Ojala et al.

Table 2

Revvatnet									
Sample	Depth (cm)	Lab ID	¹⁴ C age PB Cal AD/BC (2s		Remark				
RE9-42	39–40	Poz-61160	270 ± 30	AD 1632 ± 167	0.5 mg C				
RE9-54	50-51	Poz-61162	240 ± 30	AD 1662 ± 141	0.9 mg C				
RE9-64	58–59	Poz-61171	380 ± 30	AD 1501 ± 131					
RE9-70	63–64	Poz-61172	640 ± 80	AD 1340 ± 109	0.1 mg C				
RE9-73	66–67	Poz-61173	940 ± 90	AD 1100 ± 164	0.07 mg C				
RE9-86	78-80	Poz-61174	685 ± 30	AD 1294 ± 94	0.6 mg C				
RE9-97	87–89	Poz-61175	920 ± 30	AD 1099 ± 85					
Svartvatnet									
Sample	Depth (cm)	Lab ID	Age ¹⁴ C	Cal AD/BC (2s)	remark				
SV4c	32–33	ETH-59395	1295 ± 55	AD 723 ± 151	0.07 mg C				
SV4c	81-82	ETH-59396	2920 ± 75	1119 ± 204 BC	0.04 mg C				
SV4c	106-107	ETH-59397	$3650 \pm 60*$	2026 ± 142 BC	0.017/0.07 mg C				
SV4C-106	106–107	Poz-61177	3695 ± 30	2086 ± 72 BC					
SV4c	153–154	ETH-59398	4490 ± 100	3185 ± 277 BC	0.02 mg C				

Radiocarbon dates and their calibrated ages from Revvatnet and Svartvatnet sediment sequences. Calibrated with Oxcal 4.2 (Reimer *et al.* 2013).

* mean of replicated dates: 3596 ± 82 and 3702 ± 78 .

senting depths between 19.9 and 121.3 cm), which were selected for stepwise AF demagnetization (0 to 120 mT peak AF) in order to test the stability of the NRM. Following NRM measurements, the sample cubes were subjected to anhysteretic remanent magnetization (ARM), saturation isothermal remanent magnetization (SIRM) and the S-ratio in order to determine the carrier of the remanence and to study stratigraphical variations in magnetic mineral concentration and grain sizes (*e.g.* Thompson and Olfield 1986; Snowball and Sandgren, 2001). ARM was induced with a biasing direct field of 0.05 mT superimposed on a peak AF of 100 mT. SIRM was produced with 1000 mT, which was considered to saturate the samples, and the S-ratio was determined as IRM_{-100 mT}/SIRM_{1000 mT}. Mineral magnetic measurements were carried out with a SQUID magnetometer.

We used several dating techniques to determine the age-depth curves for Revvatnet and Svartvatnet sediment sequences. These included ¹³⁷Cs, ²¹⁰Pb, AMS ¹⁴C, and paleomagnetic dating based on paleosecular variations (PSV). The ¹³⁷Cs analysis was performed for cores longer than 5 cm at the Geological Survey of Finland using an EGandG Ortec ACE TM-2 K gamma spectrometer equipped with a four-inch NaI/TI detector. In addition, dried sediment samples of the uppermost 10 cm from Svartvatnet core SV4C were analyzed for ²¹⁰Pb, ²²⁶Ra, ¹³⁷Cs and ²⁴¹Am by direct gamma assay in the Environmental Radiometric Facility at University College London, using an ORTEC HPGe GWL series well-type coaxial low background intrinsic germanium detector. The procedure of NRM measurements for



Sedimentary environment of Arctic lakes in Hornsund

PSV dating is explained above. The obtained NRM curves were compared with the FENNOSTACK PSV reference curves (Snowball *et al.* 2007), and labeling of the major characteristics of declination and inclination followed Creer *et al.* (1976).

Plant macrofossils were picked from the long sediment cores RE9 and SV4C for AMS ¹⁴C dating (Table 2). Enough material for "standard" AMS ¹⁴C determination, performed at the Poznan Radiocarbon Laboratory, was obtained from seven (RE9) and one (SV4C) depth intervals, respectively. Additionally, plant macrofossil remains from four depth intervals in SV4C were picked for a gaseous ¹⁴C measurement technique performed at the Laboratory for Ion Beam Physics at Eidgenössische Technische Hochschule (ETH), Zürich. The technique avoids graphitization and employs direct measurements of carbon dioxide, allowing ¹⁴C-based age determination on small samples containing less than 50 mg carbon (Ruff et al. 2010). Briefly, 0.2–0.5 mg of sample material was cleaned with an acid-base-acid treatment and wrapped in aluminum capsules for combustion. The capsules were combusted in an elemental analyser (EA), the formed CO_2 trapped and then directly introduced into the gas ion source of a compact accelerator mass spectrometer (AMS) at ETHZ for radiocarbon analysis in a fully automated setup (Wacker et al. 2014). Data reduction was performed with standards and blanks of corresponding size, measured with the samples on the EA-AMS system.

Results and discussions

Lake bathymetry and hydroclimatic settings

Revvatnet. — Bathymetric characteristics of Revvatnet are presented in Fig. 3. The main basin in Revvatnet has a central location with a maximum water depth of 27 m, whereas northern and southern depressions are smaller in area and *ca*. 10 and 25 m deep, respectively. The northern basin is separated from the main basin by a narrow and only 2-m-deep passage that clearly affects the hydroclimatic settings and sedimentological characteristics of the lake. During the melting season, the water column is clearly warmer and more turbidic in the northern pool, as presented in Fig. 4. This is probably due to the discharge of warmer surface runoff waters via creeks into the basin from the north, which also increases the yield of allochthonous mineral matter. As a consequence, water in the northern pool is about 2°C warmer (5.5–6.5°C) than in the main pool (4.0–4.5°C) and twice as turbidic when determined with Formazin turbidity units (FTU). Some portion of the increased turbidity in the northern pool may be caused by increased growth of phytoplankton due to the higher water temperature.

In general, our bathymetric observations support the suggestion of Kuziemski (1959) that the profundal zone (> 7 m water depth) is extensive in Revvatnet, and its area covers approximately two-thirds of the lake's surface area. Even though Revvatnet is an overflow type of lake, as suggested by Karczewski *et al.* (1981),



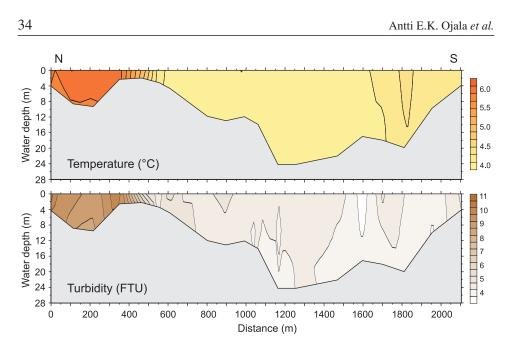


Fig. 4. The CTD profile data presented here for Revvatnet were collected along an approximately N-S-oriented survey line (20 points) in the middle of the lake. The upper panel indicates the 2D distribution of temperature and the lower panel the turbidity of the water column. The data were collected on June 17, 2013.

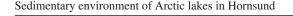
the shallow passage between pools clearly affects the sediment quality and rate of sedimentation between basins. Based on ¹³⁷Cs dating profiles, the northern basin maintains a higher rate of sedimentation than the main basin. Surface sediments are also more minerogenic (lower LOI and higher magnetic susceptibility) in the northern part of the lake than they are in the southern basin (Fig. 5). It appears that the northern basin effectively traps much of the sediment yield from the main allochthonous source (*e.g.* via creeks) in the north, and thus also maintains a fairly high rate of sedimentation. This observation is supported by sediment lithostratigraphy with abundant sand and clayed laminae in the RE8 sequence (Fig. 5). The turbidity of the Revvatnet water column and difference between separated pools was also clearly observed during fieldwork in summer 2013.

Despite the hydrological and bathymetrical characteristics of Revvatnet, monitoring by sediment trapping in the deepest point of the lake revealed that significant deposition also occurs in the southern main basin. The rate of sediment deposition during the summer open water season in late July was 1.68 g m² d⁻¹. We observed that much of the settled material was composed of fine-grained mineral material, and the organic fraction did not exceed 14% of the total sediment deposition from suspension.

Svartvatnet. — The bathymetric characteristics of Svartvatnet are presented in Fig. 3. With regards to the catchment geomorphology and bathymetry, Svartvatnet is almost like a horizontal mirror image of Revvatnet. The maximum water







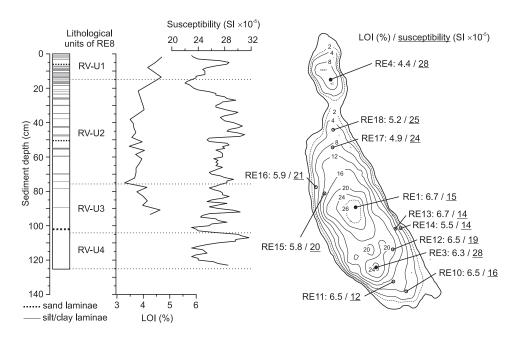


Fig. 5. Left: A lithostratigraphical log of the Revvatnet RE8 sediment sequence and its lithological units, LOI, and magnetic susceptibility. Right: LOI and magnetic susceptibility of surface sediment (0–1 cm) samples from Revvatnet.

depth of Svartvatnet is 26.5 m in the southwestern part of the lake. This depression is clearly steeper from south and west sides that from eastern and northern sides. The more narrow northern part of the lake contains several individual depressions that are mainly between 6 and 14 m deep.

Similarly to Revvatnet, the surface runoff and input of allochthonous material via creeks from the east and southeast determine the sediment accumulation in Svartvatnet. Temperature and turbidity measurements from two locations with a CTD sensor indicate that the lake is thermally stratified during the melting season, with the uppermost 5 m having a temperature of 4-5°C, and below this level ca. 4°C in the northernmost and the southern parts of the lake (Fig. 6). Spatial temperature deviation was not as evident as in Revvatnet, which may be due to the larger discharge of surface runoff entering the main basin of Svartvatnet, thus mixing more efficiently with the larger water body. However, compared with the northern basin, the water column in the southern basin of Svartvatnet was more evenly turbidic from the surface to the deepest water, suggesting ongoing deposition of sediment particles. CTD profiles also indicate that much of the allochthonous material is effectively trapped in the deepest southern part of the lake during the current melting season. A higher rate of sedimentation in the southern sector of Svartvatnet is supported by ¹³⁷Cs dating of cores SV2 and SV3 in comparison to cores SV1 and SV4C (Fig. 3). An interesting way of interpreting these results is that the sedimentation in the northern 12- to 14-m-deep basins is more dominated by deposition from an autochtho-





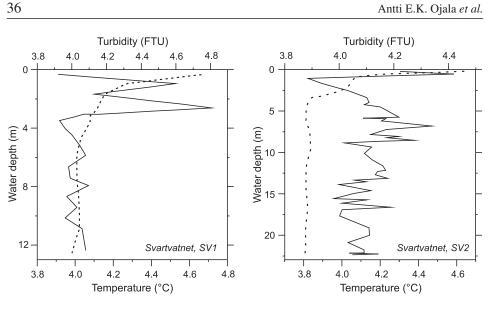


Fig. 6. Two points of CTD profiles from northern (SV1) and southern (SV2) parts of Svartvatnet (see Fig. 3 for their locations). The solid lines indicate water turbidity and the dotted lines water temperature changes with depth. The data were collected on June 14, 2013.

nous source, which is important from the viewpoint of studying biological parameters (*e.g.* chironomids) and their isotopic proxies (*e.g.* $\delta^{18}O_{chir}$), which are quantitatively indicative of summer air and water temperatures. Sediment sequences from the northern basins are also probably less affected by sediment redeposition and disturbance by the episodic input of massive allochthonous mineral material.

Sediment stratigraphy

Based on the environmental settings and observations of lake bathymetry, turbidity, and temperature, we selected several primary locations for the coring of long sediment sequences in both lakes. In this section, we report their sediment stratigraphy, physical characteristics based on LOI and mineral magnetics, and components of cores RE8 and RE9 from Revvatnet, and cores SV4B and SV4C from Svartvatnet (Fig. 3).

Revvatuet. — Visual characteristics of the sediment stratigraphy and results from LOI and magnetic susceptibility indicated that parallel cores RE8 and RE9 contained the same sedimentary strata, providing a solid basis for their correlation. The lithological units and physical proxies in Fig. 5 are presented against the RE8 depth scale, and the analyses undertaken from each core are summarized in Table 1.

The 125-cm-long sequence RE8 was divided into four separate lithological units (RV-U1 to RV-U4) based on lithostratigraphy, sediment structures, and physical parameters. The unit RV-U1 (0–15 cm) is composed of olive yellow (Munsell 2.5Y 6/6) gyttja clay with frequent laminae of clay and silt and occasional layers of fine sand. The observed laminae typically consist of a darker fine





Sedimentary environment of Arctic lakes in Hornsund

sand (or silt) lower part and a light-colored finer-grained upper part of clay (Fig. 7). The thickness of these mineral laminae couplets varies between 0.5 and 4 mm, typically being about 2 mm. Individual laminae are so thin that they cannot be identified with LOI or susceptibility, except for the thickest sandy layer at the depth of 5–7 cm causing a peak in susceptibility. These laminae couplets clearly represent episodic runoff events loaded with suspended sediment that have occurred during the snowmelt season, but they are not necessary true varves that reflect a regular and constant pattern of annual deposition (e.g. Cockburn and Lamoureux 2008; Ojala et al. 2012). However, the appearance of these laminae couplets indicates that this is a high-resolution sediment record without any temporal mixing of the sediment sequence, for example, by burrowing an-




Fig. 7. A photograph of the typical clastic laminated sediment structure of the Revvatnet surface sediment (RE8). A thick sandy lamina (5-7 cm) is partly seen in the upper part of the figure.

imals (bioturbation) or wind-driven wave activity.

The unit RV-U2 (15–76 cm) is composed of gravish brown (2.5Y 5/2) silty laminated gyttja clay. Laminae couplets still reflect grain-size variability in mineral matter, but their regularity and appearance decreases downwards in the unit. This may suggest that the increased episodic runoff intensity is only a phenomenon of the more recent past, during which the upper part of unit RV-U2 and the entire RV-U1 were deposited. LOI also decreases downwards in this unit, RV-U2, and susceptibility fluctuates according to more silty (or sandy) layers. The unit contains occasional granules and clasts, suggesting rafting from ice during the melt season. Layers of particulate organic material (plant macrofossils) appear at depths of 39, 50, 58, 63, and 66 cm.

Unit RV-U3 (76–103 cm) is composed of faintly laminated gray (2.5Y 5/1) gyttja clay. Occasional mineral layers are detectable and there are two 1-2-cm-thick layers of plant macrofossil remains at depths of 78 and 88 cm. A gradual contact to the upper unit RV-U2 is characterized by the lowest LOI recorded in the entire section. Unit RV-U3 clearly represents more massive sedimentation than the units above, thus lacking of any episodic runoff events. The basal contact contains a 1-cm-thick layer of sand and granules, possibly indicating an erosional boundary with the unit below. The lowermost unit RV-U4 (103-125 cm) is composed of massive gray (2.5Y 6/1) gyttja clay/clay.

Svartvatnet. — Similarly to the Revvatnet sequences, parallel cores SV4C and SV4B from the northernmost basin of Svartvatnet were correlated using lithostratigraphy and sediment physical proxies. Compared with RE8, the litho-





Antti E.K. Ojala et al.

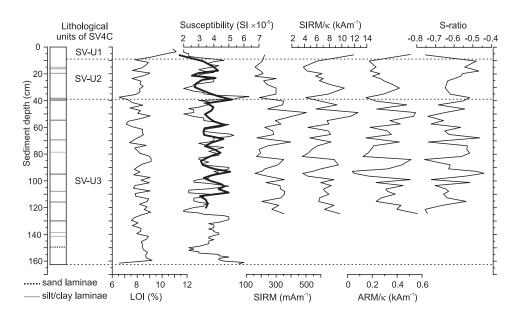


Fig. 8. A lithostratigraphical log of the Svartvatnet SV4C sediment sequence and its lithological units, LOI, magnetic susceptibility, and mineral magnetic parameters.

stratigraphy of SV4C is generally more massive with less distinct sediment structures, a higher organic content (LOI) and lower susceptibility. This implies that the process of sedimentation at the SV4 coring location has been less impacted by fluctuations in river discharge and allochthonous sediment yield than was described for the northern basin of Revvatnet, and probably also occurs in the southern basin of Svartvatnet.

We identified three lithological units from the Svartvatnet section that are plotted against the SV4C depth scale in Fig. 8. All boundaries between these three units are gradational and in general all lithological units are characterized by same type of sediment, with only minor differences in sediment composition, structure, and visual appearance. The uppermost unit SV-U1 (0–10 cm) is composed of olive brown (2.5Y 4/3) poorly compacted clay gyttja lacking any sedimentary structures. It represents the most recent sediment deposits with a higher organic content (LOI) than anywhere else in the section. The magnetic parameters SIRM/ κ and ARM/ κ indicate an increase in finer-grained magnetite possibly related to a higher LOI due to lower catchment-derived mineral matter (erosion) in this unit.

Unit SV-U2 (10–40 cm) is composed of light olive brown (2.5Y 5/3) clay gyttja with a more compacted appearance than the unit above. Under this lies unit SV-U3 (40–163 cm), which is composed of dark gray (2.5Y 4/1) clay gyttja. Units SV-U2 and SV-U3 contain thin black layers of organic remains at approximately 10-cm intervals and also sections that are lighter in color, probably due to a minor increase in mineral matter deposition. The rhythmic pattern of allochthonous mineral matter de-



Sedimentary environment of Arctic lakes in Hornsund

position can be detected with LOI values and mineral magnetic parameters. In places with a lighter sediment color, LOI is characterized by a dip, while there is a peak in values for susceptibility. At the same time, there appear low points in SIRM/ κ and ARM/ κ curves indicating a relative increase in coarser-grained magnetite in the sediment sequence. Sediment depths of 40 cm and 95 cm are typical examples of such sections. The reason for this oscillation is unclear, but it may be related to the past hydroclimatic regime in the lake-catchment system, where the more minerogenic sections could represent times of increased water turbidity due to extensive mineral suspension charge and overflow of allochthonous clastic material.

Dating of sediment sequences

Revvatnet. — Dating of the Revvatnet sediment stratigraphy presented in Fig. 5 is based on seven radiocarbon dates (Table 2) and ¹³⁷Cs profiles from long cores RE8, RE9, and surface sediment sample RE4 taken with a Kajak corer. The results are presented in Fig. 9. Below a sediment depth of 27 cm, the cesium activity is essentially zero. The first clear indication of activity appears at the depth 25 cm, which may represent the onset of cesium fallout in the early 1950s. Upwards in the sequence, there is a peak of ¹³⁷Cs at the depth of about 15 cm, which probably corre-

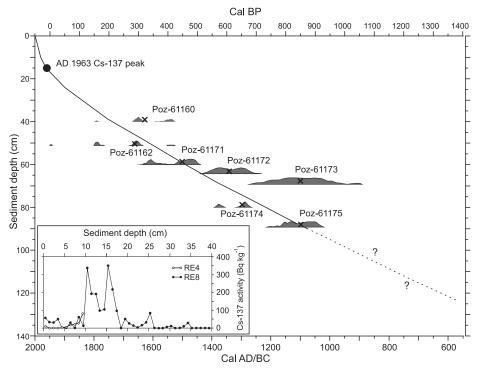


Fig. 9. An age-depth profile of the Revvatnet RE8 sequence. The black circle indicates the tight point AD 1963 from ¹³⁷Cs dating, grey areas are calibrated AMS ¹⁴C dates with 95.4% confidence levels (2s) (Oxcal 4.2, Reimer *et al.* 2013) and squares represent their median probability (see Table 2).





Antti E.K. Ojala et al.

sponds to the AD 1963 nuclear weapons testing maximum. It is followed by another peak at 10 cm depth, which possibly represents redeposition of AD 1963–1964 fallout, either from the catchment to the lake or within the lake itself. In any case, the lower peak provides a date and a rough estimate for the rate of recent sedimentation in the northern basin of Revvatnet. Excluding the massive sand layer (5–7 cm) from calculations, the mean rate of annual sedimentation is of the magnitude 2.6 mm for the last 50 years, which actually corresponds relatively well with the estimated thickness of laminae couplets in the Revvatnet stratigraphy.

Calibrated AMS radiocarbon dates of plant macrofossil remains (mainly terrestrial and aquatic bryophytes; *e.g.* Aulacomnium, Tomentypnum nitens, Calliergon sp, Rhizomnium sp, Warnstorfia ex annulata) from seven levels in the Revvatnet sediment sequence are plotted in Fig. 9. The scattered distribution of the dates with 95.4% confidence levels (2s) shows the challenge in dating temporally short records with the radiocarbon dating technique. Another point with the present ¹⁴C dates for the Revvatnet sequence is that many of them contain a rather small amount of carbon for dating, thus causing potential errors in age determinations (Table 2). Nevertheless, the calibrated ¹⁴C dates show primarily older ages with sediment depth and without any outliers with dates offset by thousands of years. This indicates that the deposition of macrofossils follows a rather logical pattern of sedimentation according to the law of superposition.

The oldest age of about 1100 cal AD from the sediment depth of 87-89 cm indicates that the entire 125-cm-long sequence from the northern basin of Revvatnet probably covers some 1300-1500 years of sediment accumulation. Considering the generally accepted occurrence of the Little Ice Age (LIA) from about AD 1350 to about AD 1850, the lowermost radiocarbon dates of the Revvatnet sequence are clearly in contradiction with Karczewski et al. (1981), who suggested that the northern basin of Revvatnet was covered by a valley glacier during the LIA. According to several studies around Svalbard (e.g. Svendsen and Mangerud 1997), the readvances of glaciers to LIA maximum extensions occurred as late as in the 19th century. If this had been the case for the Hornsund area, and if the LIA readvance had covered the northern basin of Revvatnet, one would expect to have younger ¹⁴C ages or more mixed ages with depth in the case of considerable macrofossil redeposition. Interestingly, Reusche et al. (2014) suggested that prior to the LIA there was another readvance of Linnébreen that occurred some time after 4.6 ka ago and with a retreat at about 1.6 ka ago. They proposed that this was due to increased summer temperatures rather than changes in precipitation and that the position of Linnébreen was roughly equivalent to its LIA maximum extent. The timing of this pre-LIA glacier retreat corresponds very well with the Revvatnet sediment chronology presented here. Therefore, it seems possible that the northern basin of Revvatnet was not occupied by a valley glacier during the LIA. It may also be possible that a glacier advance in Revdalen extended further during the pre-LIA than during the LIA, thus covering at least the northern basin of Revvatnet.



Sedimentary environment of Arctic lakes in Hornsund

By selecting only those dated samples that contain an adequate amount of organic material for radiocarbon dating (58–59 cm and 87–89 cm) and the ¹³⁷Cs peak in the upper section, we can derive an age-depth relationship that indicates a high rate of sedimentation (2–3 mm yr⁻¹) for the last about 50 years and approximately 0.5–0.6 mm yr⁻¹ for the preceding millennia. This type of age-depth curve has been fitted in Fig. 9 with errors within the confidence limits of the selected radiocarbon dates. Samples with the lowest carbon (63–64 and 66–67 cm) are the most offset from this curve. Note, however, that the curve is not based on any series of regression models fitted to radiocarbon dates, which we found rather misleading for the presently studied temporally short Revvatnet sequence.

Svartvatnet. — Dating of the Svartvatnet core SV4C sediment stratigraphy presented in Fig. 8 is based on five radiocarbon dates (Table 2), ²¹⁰Pb and ¹³⁷Cs profiles, and comparisons of PSV curves with regional reference curves by Snowball *et al.* (2007).

Total ²¹⁰Pb activity reaches an equilibrium with the supported ²¹⁰Pb at a depth about 8 cm in the SV4C sediment sequence (Fig. 10, Table 3). Unsupported ²¹⁰Pb activity is calculated by subtracting ²²⁶Ra activity from total ²¹⁰Pb activity. The declining trend in the gradients of unsupported ²¹⁰Pb activities from 8 cm towards the sediment surface suggests a gradual increase in the rate of sedimentation towards the present day. In addition, the ¹³⁷Cs activity of the same samples indicates a well-resolved peak at the depth of 3.5 cm. The peak was derived from the atmospheric testing of nuclear weapons, with maximum fallout in AD 1963, which is confirmed by the ²⁴¹Am peak at the same depth. Based on these observations, the constant initial concentration (CIC) model was precluded by the non-monotonic variations in unsupported ²¹⁰Pb activities, and the constant rate of supply (CRS) model was applied as a primary method for the ²¹⁰Pb chronology (Appleby and Oldfield 1978). Accord-

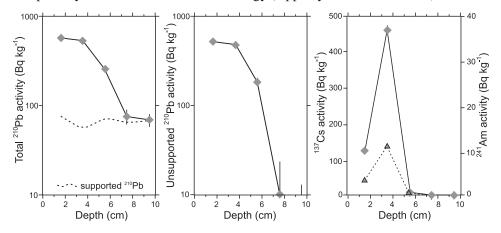


Fig. 10. Results of ²¹⁰Pb dating of the Svartvatnet core SV4C. Fallout radionuclide concentrations are shown as total and supported ²¹⁰Pb activity (left), unsupported ²¹⁰Pb activity (center), and ¹³⁷Cs (solid line) and ²⁴¹Am (dotted line) activities (right).





Table 3

Pb-210						Cum Unsupported	
Total		Supported		Unsupp		Pb-210	
Bq Kg ⁻¹	±	Bq Kg ⁻¹	±	Bq Kg ⁻¹	±	Bq m^{-2}	±
571.82	33.6	73.31	6.11	498.51	34.15	4535.7	276.9
519.04	34.37	55.07	6.65	463.97	35.01	7854.4	393.1
249.65	17.47	67.7	3.9	181.95	17.9	9974.4	465.1
73.11	13.31	63.11	3.32	10	13.72	10458.3	485.3
67.21	11.15	65.64	2.61	1.57	11.45	10504.7	501.7
64.48	28.25	65.74	7.26	-1.26	29.17	10506.4	535.9

²¹⁰Pb concentrations in Svartvatnet core SV4C.

ingly, the depth of 3.5 cm in the core is ²¹⁰Pb-dated to AD 1967, which is in good agreement with a date AD 1963 from the ¹³⁷Cs and ²⁴¹Am profiles. The age-depth chronology and sedimentation rates for the surface sediment of SV4C is based on ²¹⁰Pb dating. The data show that the rate of sedimentation has gradually increased from 0.009 g cm⁻² yr⁻¹ in the early 20th century to 0.037 g cm⁻² yr⁻¹ at present.

On the basis of the stepwise AF demagnetizations of every tenth sample measured for NRM, a ferromagnetic mineral, most likely magnetite, carries the main portion of the magnetic remanence in the Svartvatnet sediments (Fig. 11; e.g. Thompson and Olfield 1986; Snowball and Sandgren 2001). All test samples were completely demagnetized in the AF field of 100 mT and they were characterized by a median destructive field (MDF) of about 40-45 mT. This is typical behavior for fine-grained single domain and/or pseudo single domain magnetite (e.g. Thompson 1986), which is known to potentially record a strong and stable signal of NRM in the lacustrine sedimentary environment. The NRM of Svartvatnet test samples was dominated by a stable primary component of magnetic direction. Downcore variations in Svartvatnet NRM declination and inclination curves are presented and compared with the FENNOSTACK reference curve in Fig. 12. They show characteristic features that are typically seen around northern Europe, including the FENNOSTACK reference curve that is based on Finnish and Swedish lacustrine varves (Snowball et al. 2007). In particular, the correspondence between relative declination features e, f, and g and inclination features g, d, and e' can be applied for comparisons between records and importantly for assigning paleomagnetic ages for different depth levels of the Svartvatnet sediment sequence. The dated levels and assigned ages include 1290, 1840, 2210, 2590, 2670, and 4230 cal BP (see Ojala and Tiljander 2003; Snowball et al. 2007).

The AMS ¹⁴C dates (Table 2) from the direct CO₂ measurements at ETH Zürich yielded results in excellent agreement with other chronological data. The result for sample SV4C in the depth interval 106–107 cm (ETH-59397: 3650 ± 60), matches that from the "normal-sized" AMS ¹⁴C determination at the Poznan Radiocarbon laboratory (Poz-61177: 3695 ± 30) within analytical uncertainty. Furthermore, the



Sedimentary environment of Arctic lakes in Hornsund

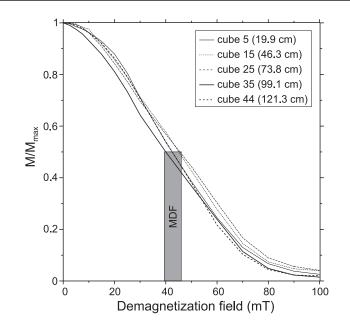


Fig. 11. AF demagnetization of samples 5, 15, 25, 35, and 44 indicate that the fine-grained magnetite is the probably carrier of NRM in the Svartvatnet SV4B sediment sequence.

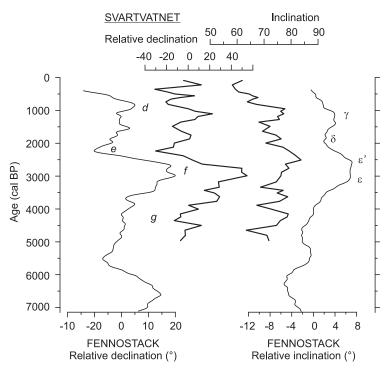


Fig. 12. Records of NRM inclination and declination from Svartvatnet core SV4B compared with FENNOSTACK reference curves (Snowball *et al.* 2007, see also Ojala and Tiljander 2003).





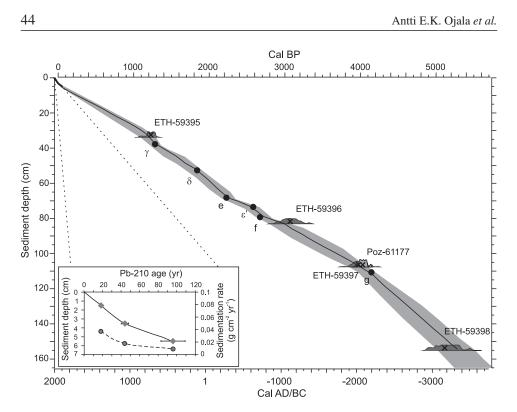


Fig. 13. An age-depth profile of the Svartvatnet SV4C sequence. Dating of the topmost *ca*. 5 cm is based on ²¹⁰Pb and ¹³⁷Cs (solid black line). Calibrated AMS ¹⁴C dates with 95.4% confidence levels (2s) are given in darker gray, black crosses represent their 2s median probability (Oxcal 4.2, Reimer *et al.* 2013) and black dots represent PSV dates from Ojala and Tiljander (2003) and Snowball *et al.* (2007) (see Fig. 12). The age-depth relationship shaded with light gray is based on the Bayesian P-sequence deposition model by Bronk Ramsey (2008, 2009).

calibrated (IntCal13; Reimer *et al.* 2013) ¹⁴C data are consistent with the paleomagnetic PSV ages, supporting the reliability of the obtained chronology.

An age-depth model for the Svatvatnet SV4C core was constructed based on ²¹⁰Pb, five AMS radiocarbon dates and six PSV age constrains using a Bayesian P-sequence deposition model in Oxcal 4.2 software (Bronk Ramsey 2008, 2009) (Fig. 13). PSV points were fitted to the model with $\pm 2\%$ uncertainties that are based on varve chronological age error estimates of the FENNOSTACK reference curves (Snowball *et al.* 2007). The dating results and the constructed age-depth model demonstrate that the SV4C sediment sequence covers a more than 5000-year-long sedimentary archive with an average deposition rate of about 0.3 mm yr⁻¹ for the entire sequence. The rate of sedimentation probably increased during the 20th century, as indicated by the ²¹⁰Pb dating. The dating results also indicate that the SV4C sequence is characterized by a stable and continuous sedimentation throughout the section. No hiatuses or indications of erosion or slumping of sediment (turbidites) are observed in the sequence, which is supported by a smooth fit of the age-depth model. Such a fit and well-established sediment chronology provides a solid basis



Sedimentary environment of Arctic lakes in Hornsund

for paleoclimatic reconstructions from fossil chironomid assemblages, the oxygen isotope composition ($d^{18}O_{chir}$) of their head capsules, and sediment palmitic acid dD values of the Svartvatnet sediment sequence.

Conclusions

In the environmental settings of the present study area, hydroclimatic processes evidently affect sediment transportation, distribution, and accumulation in lakes Revvatnet and Svartvatnet. Results from CTD measurements and sediment trapping, combined with sedimentological characteristics, indicate that there are several basins in Revvatnet and Svartvatnet that potentially maintain stable and continuous sedimentation.

The northern basin of Revvatnet has an interesting high-resolution stratigraphy with laminated sediment sequence, and an increased rate of sedimentation and catchment-derived sediment yield towards the present day. However, the sediment sequence is highly minerogenic, contains too coarse-grained material for dating with PSV method, and does not contain a sufficient quantity of fossil chironomid head capsules for paleoclimatic reconstructions. Nevertheless, the AMS ¹⁴C dating results suggest that the 130-cm-long sequence could represent sedimentation of the last 1000–1500 years, which is somewhat contradictory with the previous assumptions that LIA glacier advance would have covered at least the northern part of the Revvatnet basin.

The northern basin of Svartvatnet provides a potential sedimentary sequence for studies of environmental and climate change in Arctic lake during the last approximately 5000 years. Based on stratigraphy, dating, and a Bayesian age-depth model, cores SV4B and SV4C probably represent continuous and stable sedimentation with an interesting oscillation feature and a sufficient amount of fossil chironomid head capsules for paleolimnological reconstructions. Such a secured chronology with multiple dating methods provides an intriguing starting point for multiproxy studies on climate change and the environmental response in this remote Arctic lake.

Acknowledgements. — This paper is a contribution to the QUAL-project funded by the Academy of Finland (A.E.K. Ojala, grant no. 259343). We thank the crew of the Polish Polar Station in Hornsund for friendly atmosphere and logistical support during the research and Minna Väliranta for help with plant macrofossil identification. We also thank the reviewers Tony Walker and Andrzej Tatur for their very helpful comments on the paper.

References

APPLEBY P.G. and OLDFIELD F. 1978. The calculation of ²¹⁰Pb dates assuming a constant rate of supply of unsupported ²¹⁰Pb to the sediment. *Catena* 5: 1–8.





Antti E.K. Ojala et al.

BIRKENMAJER K. and OLSSON I.U. 1970. Radiocarbon dating of raised marine terraces at Hornsund, Spitsbergen, and the problem of land uplift. Norsk Polarinstitutt, Årbok 1969: 2-43.

BIRKS H.J.B. 2008. Holocene climate research – progress, paradigms, and problems. In: R.W. Battarbee and H.A. Binney (eds) Natural climate variability and global warming – a Holocene perspective. Wiley-Blackwell, Chichester: 7-57.

BRAUER A., HAJDAS I., BLOCKLEY S.P.E, BRONK RAMSEY C., CHRISTL M., IVY-OCHS S., MOSELEY G.E., NOWACZYK N.N., RASMUSSEN S.O., ROBERTS H.M., SPÖTL C., STAFF R.A. and SVENSSON A. 2014. The importance of independent chronology in integrating records of past climate change for the 60-8 ka INTIMATE time interval. Quaternary Science Reviews 106: 47-66.

BRONK RAMSEY C. 2008. Deposition models for chronological records. Quaternary Science Reviews 27: 42-60.


BRONK RAMSEY C. 2009. Bayesian analysis of radiocarbon dates. Radiocarbon 51: 337-360.

- BUTRYM J., LINDNER L., MARKS L. and SZCZĘSNY R. 1987. First thermoluminescence datings of Pleistocene sediments from Sørkapp Land, Spitsbergen. Polish Polar Research 8: 217-229.
- CALLAGHAN T.V., BJÖRN L.O., CHAPIN III F.S., CHERNOV Y., CHRISTENSEN T.R., HUNTLEY B., IMS R., JOHANSSON M., RIEDLINGER D.J., JONASSON S., MATVEYEVA N., OECHEL W., PANIKOV N. and SHAVER G. 2005. Arctic tundra and polar desert ecosystems. In: Arctic Climate Impact Assessment. Arctic Council, Cambridge University, New York: 243–352.
- CAREY M.P. and ZIMMERMAN C.E. 2014. Physiological and ecological effects of increasing temperature on fish production in lakes of Arctic Alaska. Ecology and Evolution 4: 1981–1993.
- COCKBURN J.M.H. and LAMOUREUX S.F. 2008. Inflow and lake controls on short-term mass accumulation and sedimentary particle size in a High Arctic lake: implications for interpreting varved lacustrine sedimentary records. Journal of Paleolimnology 40: 923-942.
- CREER K.M., GROSS D.L. and LINEBACK J. 1976. Origin of the regional geomagnetic variations recorded by Wisconsin and Holocene sediments from Lake Michigan, U.S.A., and Lake Windermere, England. Geological Society of American Bulletin 87: 531-540.
- FORMAN S.L., LUBINSKI D.J., INGÓLFSSON Ó, ZEEBERG J.J., SNYDER J.A., SIEGERT M.J. and MATISHOV G.G. 2004. A review of postglacial emergence on Svalbard, Franz Josef Land and Novaya Zemlya, northern Eurasia. Quaternary Science Reviews 23: 1391-1434.
- GULLESTAD N. and KLEMETSEN A. 1997. Size, age and spawning frequency of landlocked arctic charr Salvelinus alpinus (L.) in Svartvatnet, Svalbard. Polar Research 16: 85-92.
- HUANG Y., SHUMAN B., WANG Y. and WEBB T. 2002. Hydrogen isotope ratios of palmitic acid in lacustrine sediments record late Quaternary climate variations. Geology 30: 1103–1106.
- HÅKANSSON L. and JANSSON M. 1983. Principles of lake sedimentology. Springer-Verlag, Berlin: 316 pp.
- JAKOBSSON M., ANDREASSEN K., BJARNADÓTTIR L.R., DOVE D., DOWDESWELL J.A., ENGLAND J.H., FUNDER S., HOGAN K., INGÓLFSSON Ó., JENNINGS A., LARSEN N.K., KIRCHNER N., LANDVIK J.Y., MAYER L., MIKKELSEN N., MÖLLER P., NIESSEN F., NILSSON J., O'REGAN M., POLYAK L., NØRGAARD-PEDERSEN N. and STEIN R. 2014. Arctic Ocean glacial history. Quaternary Science Reviews 92: 40-67.
- KARCZEWSKI A. 1984. Hornsund, Spitsbergen. Geomorphology map 1:75000. Silesian University, Katowice.
- KARCZEWSKI A., KOSTRZEWSKI A. and MARKS L. 1981. Late Holocene glacier advances in Revdalen, Spitsbergen. Polish Polar Research 2: 51–61.
- KAUFMAN D.S., SCHNEIDER D.P., MCKAY N.P., AMMANN C.M., BRADLEY R.S., BRIFFA K.R., MILLER G.H., OTTO-BLIESNER B.L., OVERPECK J.T., VINTHER B.M. and Arctic Lakes 2k Project Members 2009. Recent warming reverses long-term arctic cooling. Science 325: 1236–1239.
- KUZIEMSKI J. 1959. Some results of observations of inland waters on Spitsbergen in summer 1958. Przegląd Geofizyczny 4: 179–197.



Sedimentary environment of Arctic lakes in Hornsund

- LAMOUREUX S. 2012. Lake and catchment process studies in the Canadian Arctic to improve our understanding of the formation and environmental signal of clastic varves. *3rd PAGES Varves Working Group Workshop, Terra Nostra* 2012/1: 56–58.
- LINDNER L. and MARKS L. 1993. Middle and Late Quaternary evolution of the Hornsund region, South Spistbergen. *Polish Polar Research* 14: 275–292.
- LUOTO T.P., KAUKOLEHTO M., WECKSTRÖM J., KORHOLA A. and VÄLIRANTA M. 2014. New evidence of warm early-Holocene summers in subarctic Finland based on an enhanced regional chironomid-based temperature calibration model. *Quaternary Research* 81: 50–62.
- ŁUPIKASZA E. 2013. Atmospheric precipitation. In: A.A. Marsz and A. Styszyńska (eds) Climate and climate change at Hornsund, Svalbard. The publishing house of Gdynia Maritime University, Gdynia: 199–212.
- MAJEWSKI W., SZCZUCIŃSKI W. and ZAJĄCZKOWSKI M. 2009. Interactions of Arctic and Atlantic water-masses and associated environmental changes during the last millennium, Hornsund (SW Svalbard). *Boreas* 38: 529–544.
- MARSZ A.A. 2013. Air temperature. In: A.A. Marsz and A. Styszyńska (eds) Climate and climate change at Hornsund, Svalbard. Wydawnictwo Akademii Morskiej w Gdynia, Gdynia: 145–187.
- MARSZ A.A. and STYSZYŃSKA A. (eds) 2013. *Climate and climate change at Hornsund, Svalbard*. Wydawnictwo Akademii Morskiej w Gdyni, Gdynia: 402 pp.
- OJALA A.E.K. and TILJANDER M. 2003. Testing the fidelity of sediment chronology: comparison of varve and paleomagnetic results from Holocene lake sediments from central Finland. *Quater*nary Science Reviews 22: 1787–1803.
- OJALA A.E.K., FRANCUS P., ZOLITSCHKA B., BESONEN M. and LAMOUREUX S.F. 2012. Characteristics of sedimentary varve chronologiesea review. *Quaternary Science Reviews* 43: 45–60.
- PĘKALA K. 1989. Quaternary deposits of the Hans Glacier forefield (Hornsund, Spitsbergen). In: Polar Session "Natural environment research of West Spitsbergen". Instytut Nauk o Ziemi UMCS w Lublinie: 191–204.
- PUTKINEN S. and SAARELAINEN J. 1998. Kullenbergin näytteenottimen uusi kevennetty malli [A lighter model of Kullenberg's sampler]. *Geologi* 50: 22–23.
- RASMUSSEN T.L. THOMSEN E., SLUBOWSKA M.A., JESSEN S., SOLDHEIM A. and KOÇ N. 2007. Paleoceanographic evolution of the SW Svalbard margin (76 degrees N) since 20,000 ¹⁴C yr BP. *Quaternary Research* 67: 100–114.
- REIMER P.J., BARD E., BAYLISS A., BECK J.W., BLACKWELL P.G., BRONK RAMSEY C., BUCK C.E., CHENG H., EDWARDS R.L., FRIEDRICH M., GROOTES P.M., GUILDERSON T.P., HAFLIDASON H., HAJDAS I., HATTÉ C., HEATON T.J., HOFFMANN D.L., HOGG A.G., HUGHEN K.A., KAISER K.F., KROMER B., MANNING S.W., NIU M., REIMER R.W., RICHARDS D.A., SCOTT E.M., SOUTHON J.R., STAFF R.A., TURNEY C.S.M. and VAN DER PLICHT J. 2013. IntCal13 and Marine13 radiocarbon age calibration curves 0–50,000 years cal BP. *Radiocarbon* 55: 1869–1887.
- RENBERG I. 1991. The HOK-Kajak sediment corer. Journal of Limnology 6: 167–170.
- REUSCHE M., WINSOR K., CARLSON A.E., MARCOTT S.A., ROOD D.H., NOVAK A., ROOF S., RETELLE M., WERNER A., CAFFEE M. and CLARK P.U. 2014. ¹⁰Be surface exposure ages on the late-Pleistocene and Holocene history of Linnebreen on Svalbard. *Quaternary Science Reviews* 89: 5–12.
- RUFF M., FAHRNI S., GÄGGELER H.W., HAJDAS I., SUTER M., SYNAL H.-A., SZIDAT S. and WACKER L. 2010. Online radiocarbon measurements of small samples using elemental analyser and MICADAS gas ion source. *Radiocarbon* 52: 1645–1656.
- SERREZE M.C. and BARRY R.G. 2011. Processes and impacts of Arctic amplification: A research synthesis. *Global and Planetary Change* 77: 85–96.
- SHI F., YANG B., MAIRESSE A., VON GUNTEN L., LI J., BRÄUNING A., YANG F. and XIAO X. 2013. Northern Hemisphere temperature reconstruction during the last millennium using multiple annual proxies. *Climate Research* 56: 231–244.





Antti E.K. Ojala et al.

SNOWBALL I. and SANDGREN P. 2001. Application of mineral magnetic techniques to paleolimnology. In: W.M. Last and J.P. Smol (eds) Developments in paleoenvironmental research. Tracking environmental change using lake sediments. Vol. 2: Physical and geochemical methods. Kluwer Academic Publishers, Dordrecht: 217–237.

SNOWBALL I., ZILLÉN L., OJALA A., SAARINEN T. and SANDGREN P. 2007. Fennostack and Fennorpis: varve dated Holocene palaeomagnetic secular variation and relative palaeointensity stacks for Fennoscandia. *Earth and Planetary Science Letters* 255: 106–116.

SVENDSEN J.I. and MANGERUD J. 1997. Holocene glacial and climatic variations on Spitsbergen, Svalbard. *Holocene* 7: 45–57.

SVENDSEN J.I., ALEXANDERSON H., ASTAKHOV V.I., DEMIDOV I., DOWDESWELL J.A., FUNDER S., GATAULLIN V., HENRIKSEN M., HJORT C., HOUMARK-NIELSEN M., HUBBERTEN H.W., INGÓL-FSSON Ó., JAKOBSSON M., KJÆR K.H., LARSEN E., LOKRANTZ H., LUNKKA J.P., LYSÅ A., MANGERUD M., MATIOUCHKOV A., MURRAY A., MÖLLER P., NIESSEN F., NIKOLSKAYA O., POLYAK L., SAARNISTO M., SIEGERT C., SIEGERT M.J., SPIELHAGEN R. and STEIN R. 2004. Late Quaternary ice sheet history of northern Eurasia. *Quaternary Science Reviews* 23: 1229–1271.

THOMPSON R. 1986. Modelling magnetization data using SIMPLEX. *Physics of the Earth and Plan*etary Interiors 42: 113–27.

THOMPSON R. and OLDFIELD F. 1986. Environmental magnetism. Allen and Undwin, London: 227 pp.

TROELS-SMITH J. 1955. Characterisation of unconsolidated sediments. Geological Survey of Denmark, ser IV, 3: 1–73.

VERBRUGGEN F., HEIRI O., REICHART G.J. and LOTTER A.F. 2010. Chironomid δ^{18} O as a proxy for past lake water δ^{18} O: a Lateglacial record from Rotsee (Switzerland). *Quaternary Science Reviews* 29: 2271–2279.

VINCENT V.F. 2009. Effects of climate change on lakes. *In*: G.E. Likens (ed.) *Encyclopedia of Inland Waters*, Vol. 3. Elsevier, Oxford: 55–60.

WACKER L., FAHRNI S.M., HAJDAS I., MOLNAR M., SYNAL H.A., SZIDAT S. and ZHANG Y.L. 2013. A versatile gas interface for routine radiocarbon analysis with a gas ion source. *Nuclear Instruments and Methods in Physics Research B* 294: 315–319.

WOOLLER M., WANG Y. and AXFORD Y. 2008. A multiple stable isotope record of Late Quaternary limnological changes and chironomid paleoecology from northeastern Iceland. *Journal of Paleolimnology* 40: 63–77.

ZOLITSCHKA B., FRANCUS P., OJALA A.E.K. and SCHIMMELMANN A. 2015. Varves in lake sediments – a review. *Quaternary Science Reviews* 117: 1–41.

> Received 12 June 2015 Accepted 11 January 2016